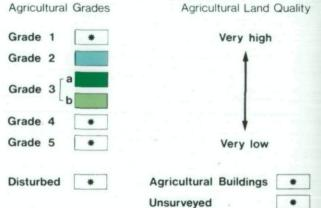


# Agricultural Land Classification Scotland Wood Farm Maidwell, Northants

#### AGRICULTURAL LAND



#### NON AGRICULTURAL LAND

Land predominantly in urban use
Other land primarily in non-agricultural use

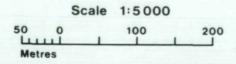


\* Land in this category does not occur on this map

SOURCE MAPS Base maps taken from the O.S. 1:10000

SP77NW

This map is accurate only at the scale shown. Any enlargement could be misleading

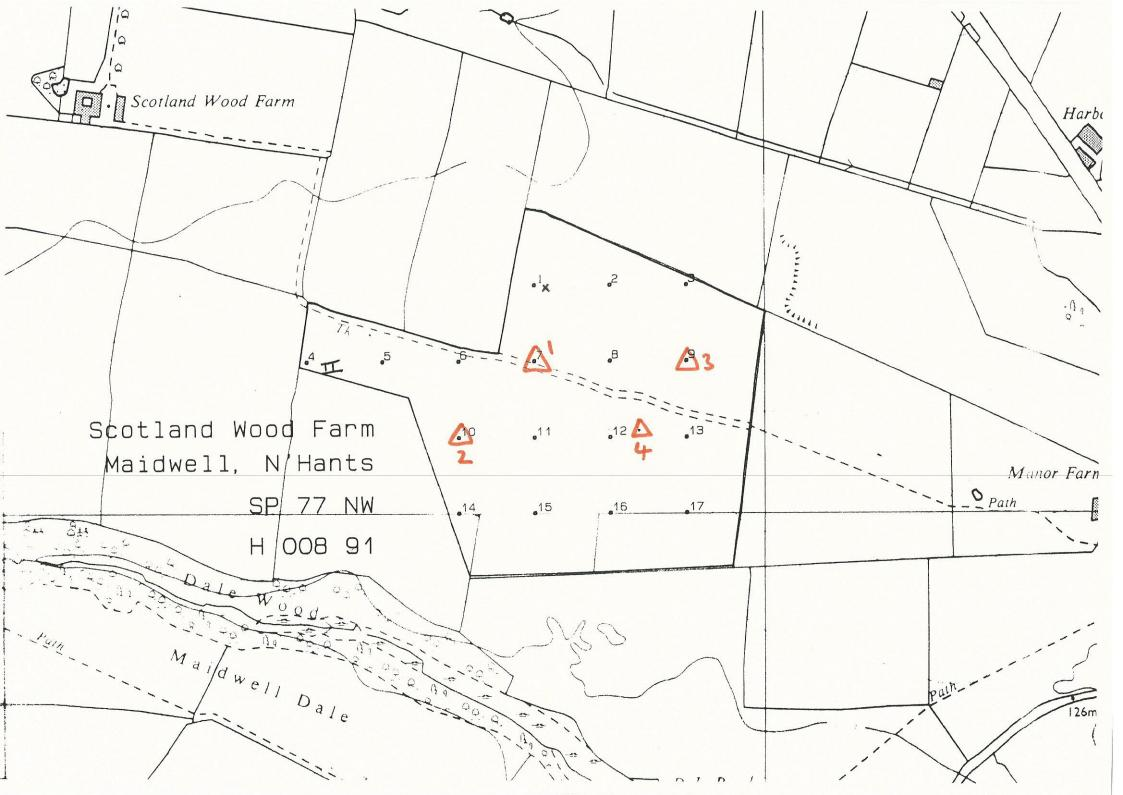


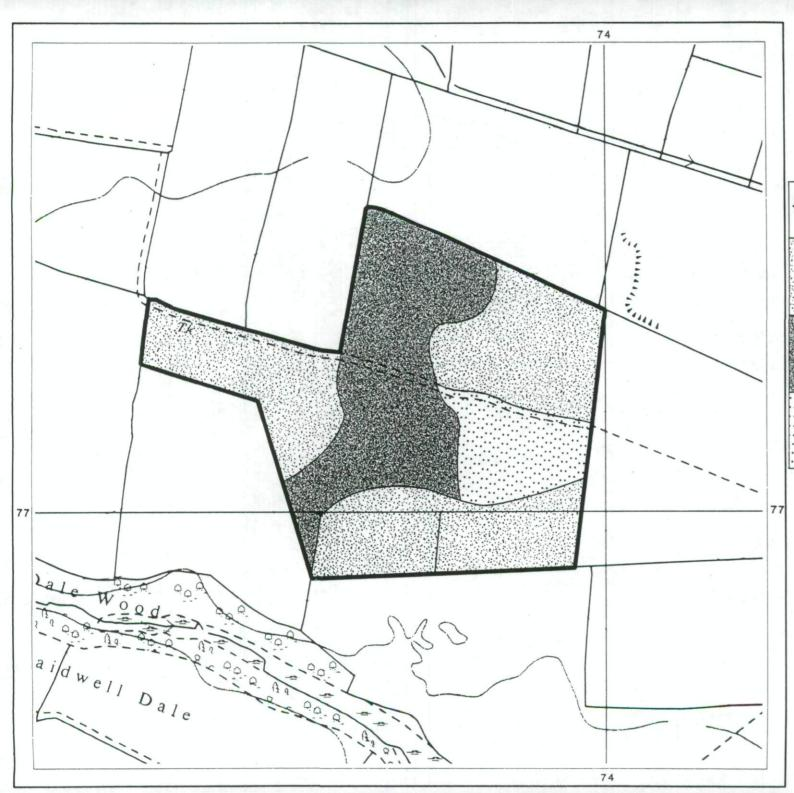
Drawn by the Cartographic Unit, Farm & Countryside Service Cambridge.Ref. H 8 91 Ordnance Survey maps reproduc

Ordnance Survey maps reproduced with the permission of the Controlle H.M.S.O.

© Crown Copyright reserved 1991







## Scotland Wood Farm Maidwell, Northants


### SOIL TYPES

SOIL	TOPSOIL	UPPER SUBSOIL	LOWER SUBSOIL
100	0-30cm	30-50/65cm	50/65-120cm
1	SCL or HCL v.sli stony	SCL or HCL v.sli-sli stony *	SCL, HCL or C v.sli-v.stony *
2	HCL	c	
3	mod stony HCL (Limestone)	MS	

\* Limestones or Ironstones, occasionally Flints

SOURCE MAPS Base maps taken from the O.S. 1:10000 SP77NW

This map is accurate only at the scale shown. Any enlargement could be misleading



Drawn by the Cartographic Unit, Farm & Countryside Service Cambridge.Ref. H 8 91

Ordnance Survey maps reproduced with the permission of the Controller, H.M.S.O.

O Crown Copyright reserved 1991

