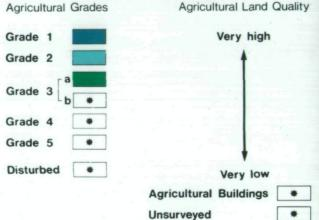


Agricultural Land Classification Block Fen, Mepal, Cambridgeshire

AGRICULTURAL LAND



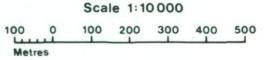
NON AGRICULTURAL LAND

Land predominantly in urban use
Other land primarily in non-agricultural use

* Land in this category does not occur on this map

SOURCE MAPS Base maps taken from the O.S. Sheets **TL 48 SW**

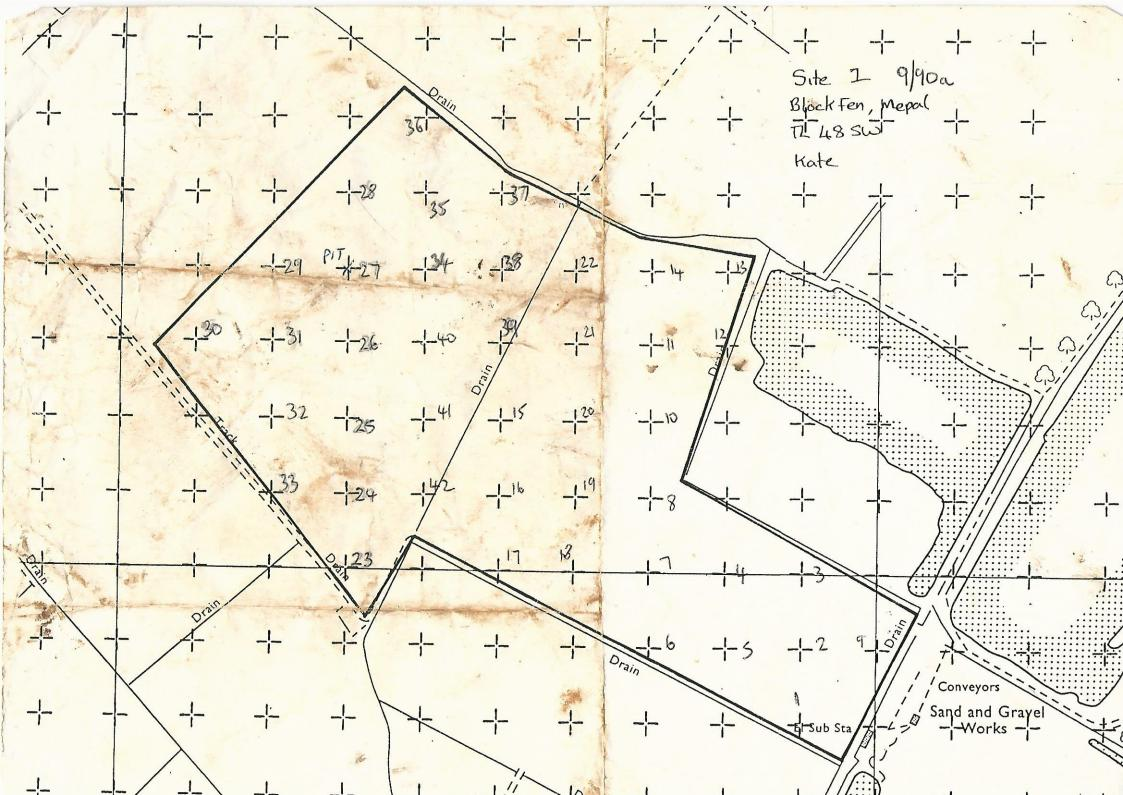
This map is accurate only at the scale shown. Any enlargement could be misleading

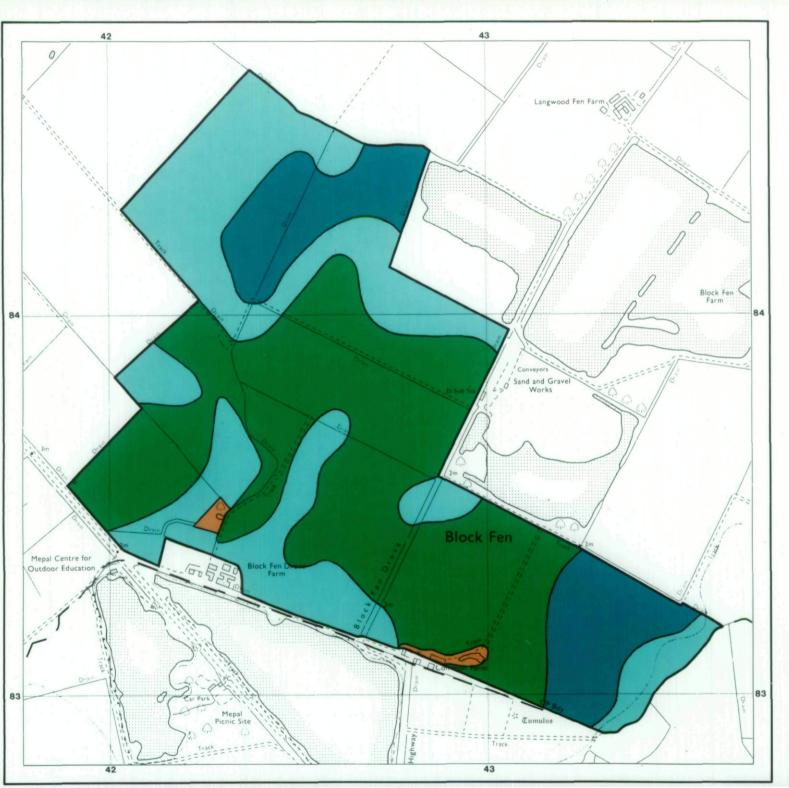


Ordnance Survey maps reproduced with the permission of the Controller H.M.S.O.

© Crown Copyright reserved 1989

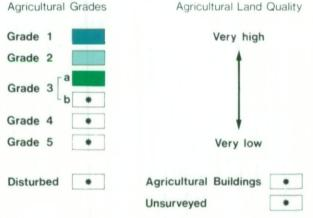
Drawn by the Cartographic Unit, Farm & Countryside Service, M.A.F.F. Cambridge.Ref.H 14 89





Agricultural Land Classification Proposed Mineral Extraction Block Fen, Mepal, Cambs

AGRICULTURAL LAND



NON AGRICULTURAL LAND

Land predominantly in urban use

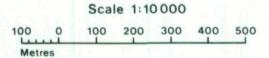
Other land primarily in non-agricultural use



* Land in this category does not occur on this map

SOURCE MAPS Base maps taken from the O.S. 1:10000 Sheets TL 48 SW

This map is accurate only at the scale shown. Any enlargement could be misleading

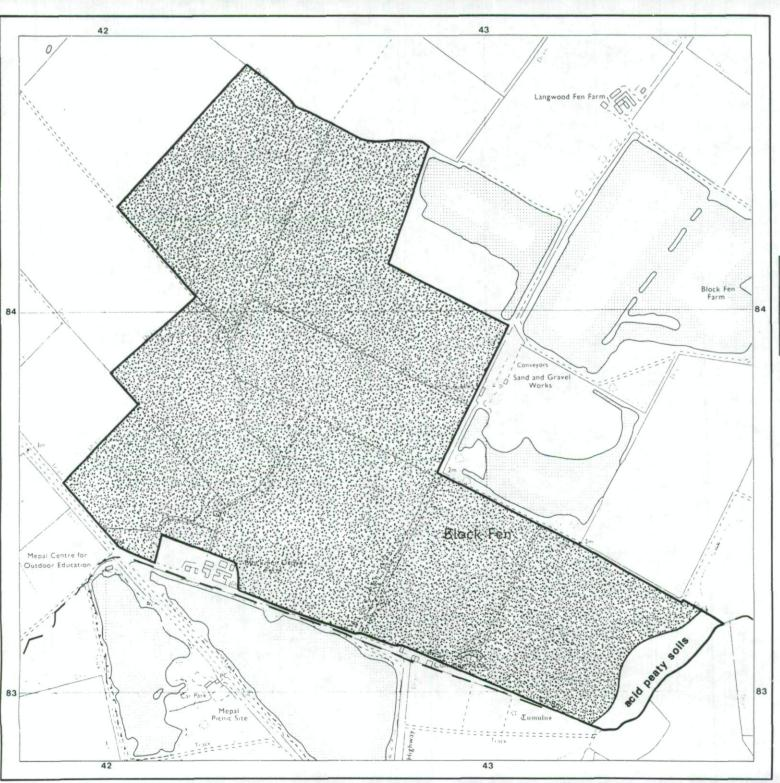


Drawn by the Cartographic Unit, Farm & Countryside Service Cambridge.Ref.

Ordnance Survey maps reproduced with the permission of the Controller H.M.S.O.

H.M.S.O.
© Crown Copyright reserved 1990





Proposed Mineral Extraction Block Fen, Mepal, Cambs

SOIL TYPES

SOIL TYPE	TOPSOIL	UPPER SUBSOIL	LOWER SUBSOIL
	v.sli stony (v.occ.mod.stony) SL, SZL or MCL	v.sli to v.stony SL, SCL or CL with occ. LS, C & SL pockets	gravel deposit

SOURCE MAPS Base maps taken from the O.S. 1:10000 Sheets TL 48 SW

This map is accurate only at the scale shown. Any enlargement could be misleading

Scale 1:10 000

100 0 100 200 300 400 500 Metres

Drawn by the Cartographic Unit. Farm & Countryside Service

Cambridge.Ref.
Ordnance Survey maps reproduced with the permission of the Controlle

H.M.S.O. 6 Crown Copyright reserved 1990

