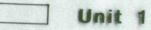
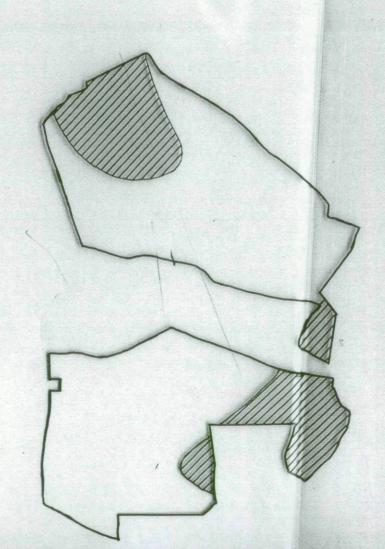
# Land at Harbridge, Hampshire

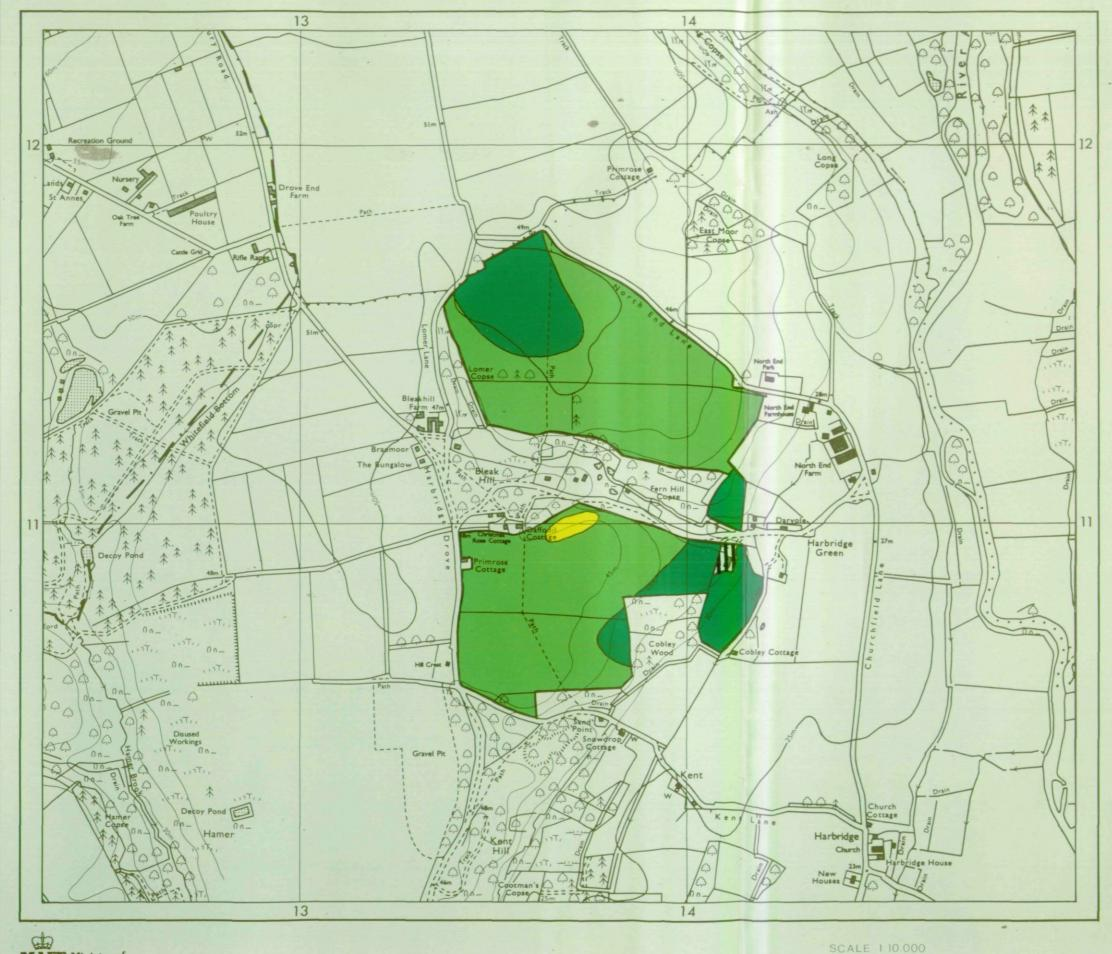
Soil Ty



Unit 2



## Land at Harbridge, Hampshire



## **Agricultural Land Classification**

### AGRICULTURAL LAND

Grade		Quality	Area	% of Total
Grade 1	Not present	excellent	ha	%
Grade 2	Not present	very good	ha	%
Grade 3a		good	13.52ha	23%
Grade 3b		moderate	44.55ha	76%
Grade 4		poor	0.67ha	1 %
Grade 5	Not present	very poor	ha	%

Total area of agricultural land surveyed 58.74ha

Agricultural buildings

Woodland

Not surveyed

Not present

Not present Not present

#### NON-AGRICULTURAL LAND

Land predominantly in urban use

Land in non-agricultural use

59.14ha

For further information consult "Agricultural Land Classification

of England and Wales (Revised guidelines and criteria for grading the quality of agricultural land)", M.A.F.F., 1988.

SOURCE MAPS

Total area of site

SU 11 SW



Surveyed by the Resource Planning Team 7/92 Map compiled and produced by the Cartographic Unit, Resource Planning Team, Guildford Statutory Group, Agricultural Development and Advisory Service. Reference no. 1508/038/92 MAFF Reference no.

Ordnance Survey information reproduced with the sanction of the Controller, H.M.S.O.

Reproduction of this map in whole or in part is prohibited without the prior permission of M.A.F.F.

This map is accurate only at the scale shown.

