

Map 1: Location of Williamston Common

Legend

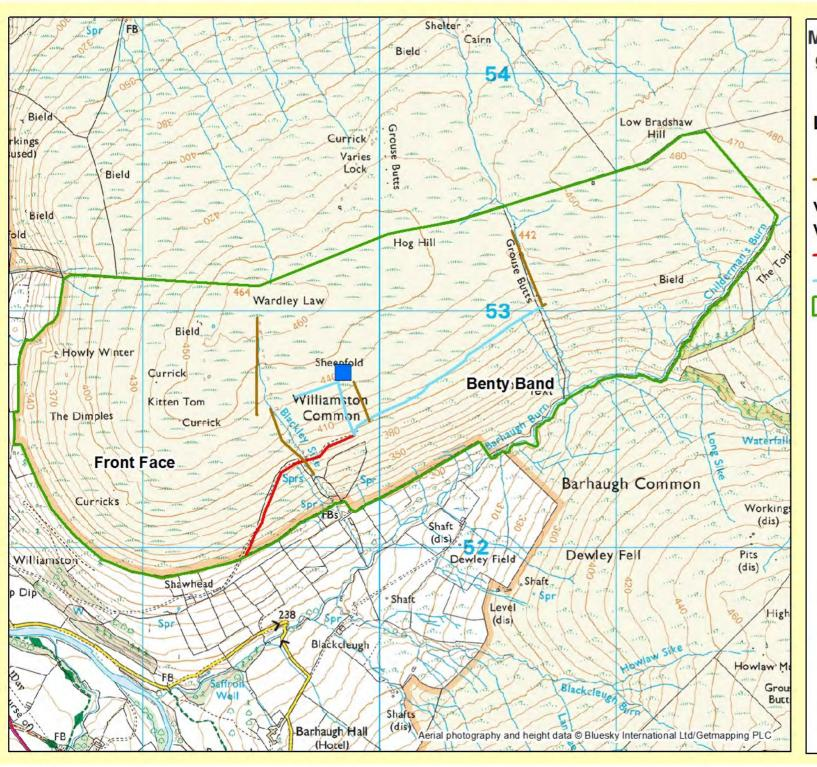
Boundary of Williamston Common





Scale (at A4): 1:16,798

© Crown copyright and database right 2016. Ordnance Survey 100022021. Map produced on DD/MM/2016 by Evidence Services, Natural England



Map 2: Access track, lines of grouse butts and lunch hut

Legend

The Cott lunch hut

Grouse butts

vehicles

VEHICLES

Surfaced

Unsurfaced

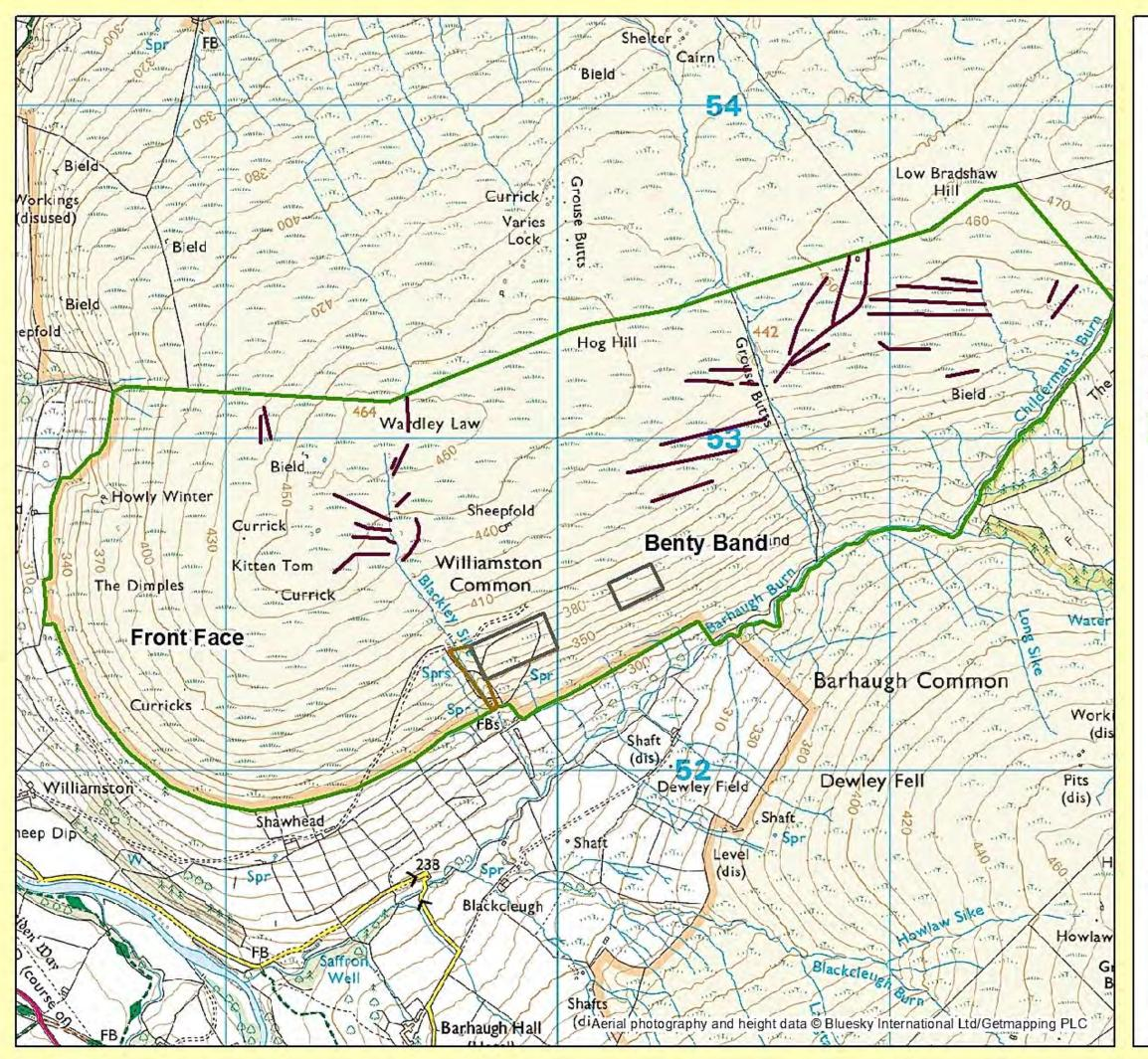
Boundary of Williamston common (1





Scale (at A4): 1:16,000

© Crown copyright and database right 2016. Ordnance Survey 100022021. Map produced on DD/MM/2016 by Evidence Services, Natural England



Map 3: Grip blocking, tree planting and eroded areas

Legend

Tree

Exclosure

- Trees

active drains_polyline

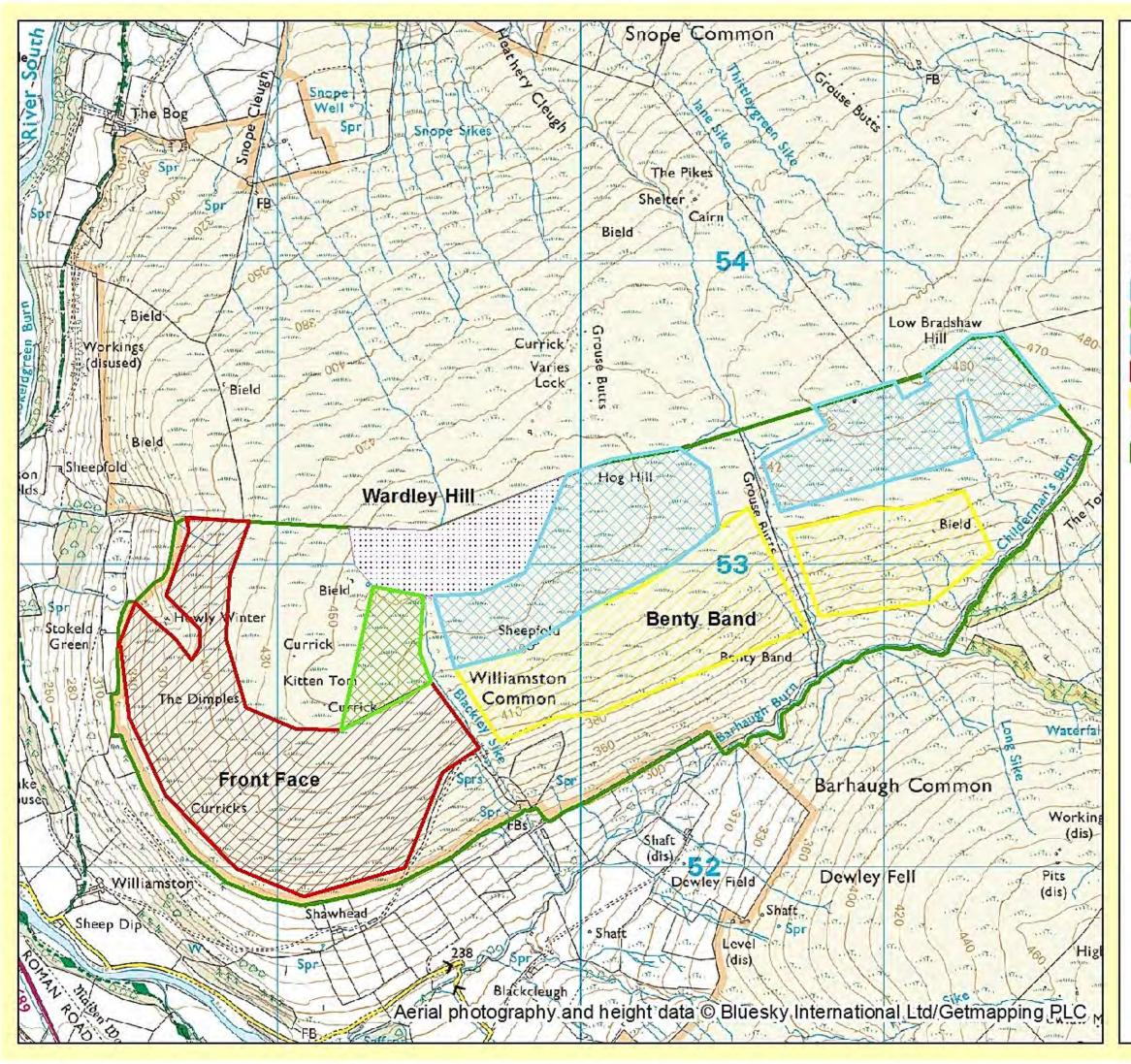
Boundary of Williamston Common





Scale (at A4): 1:16,000

© Crown copyright and database right 2016. Ordnance Survey 100022021. Map produced on DD/MM/2016 by Evidence Services, Natural England



Map 4: Joint Outcomes

Legend

Joint outcomes

Outcome

- Blanket bog restoration area cutting
- Blanket bog restoration area burning or cutting
- Blanket bog restoration area cutting
- Diversify dry heath along front face
 - Extension of dry heath
- - Boundary of Williamston common (1)



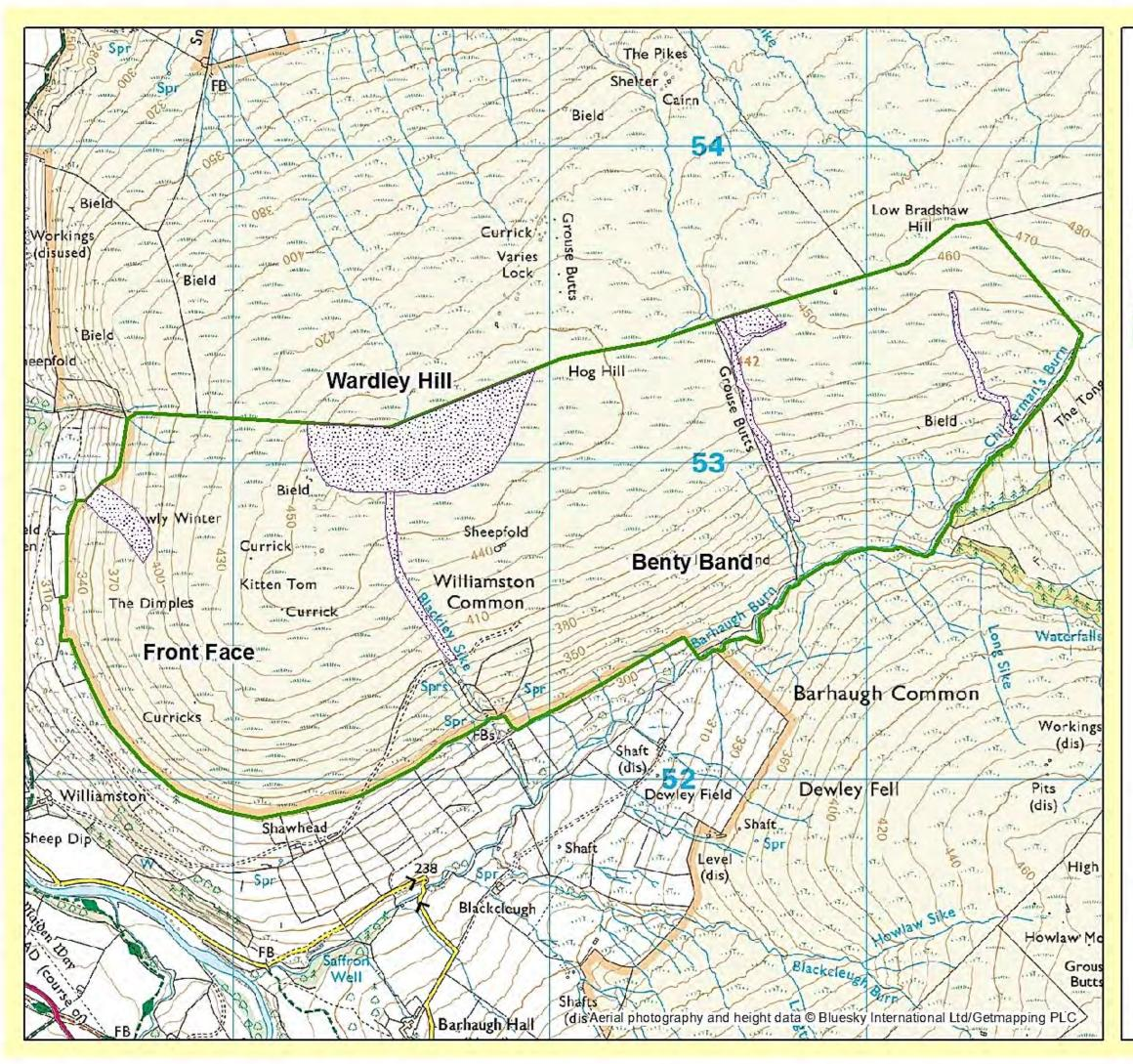
Scale (at A4): 1:17,091

Map produced by [user name], [team]



Date: xx/xx/2016. Map Reference: xxxxxx

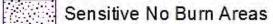
Contains, or is derived from, information supplied by Ordnance Survey. © Crown copyright and database rights 2016. Ordnance Survey 100022021.



Map 5: Location of Sensitive No Burn Areas

Legend

- Outcomes



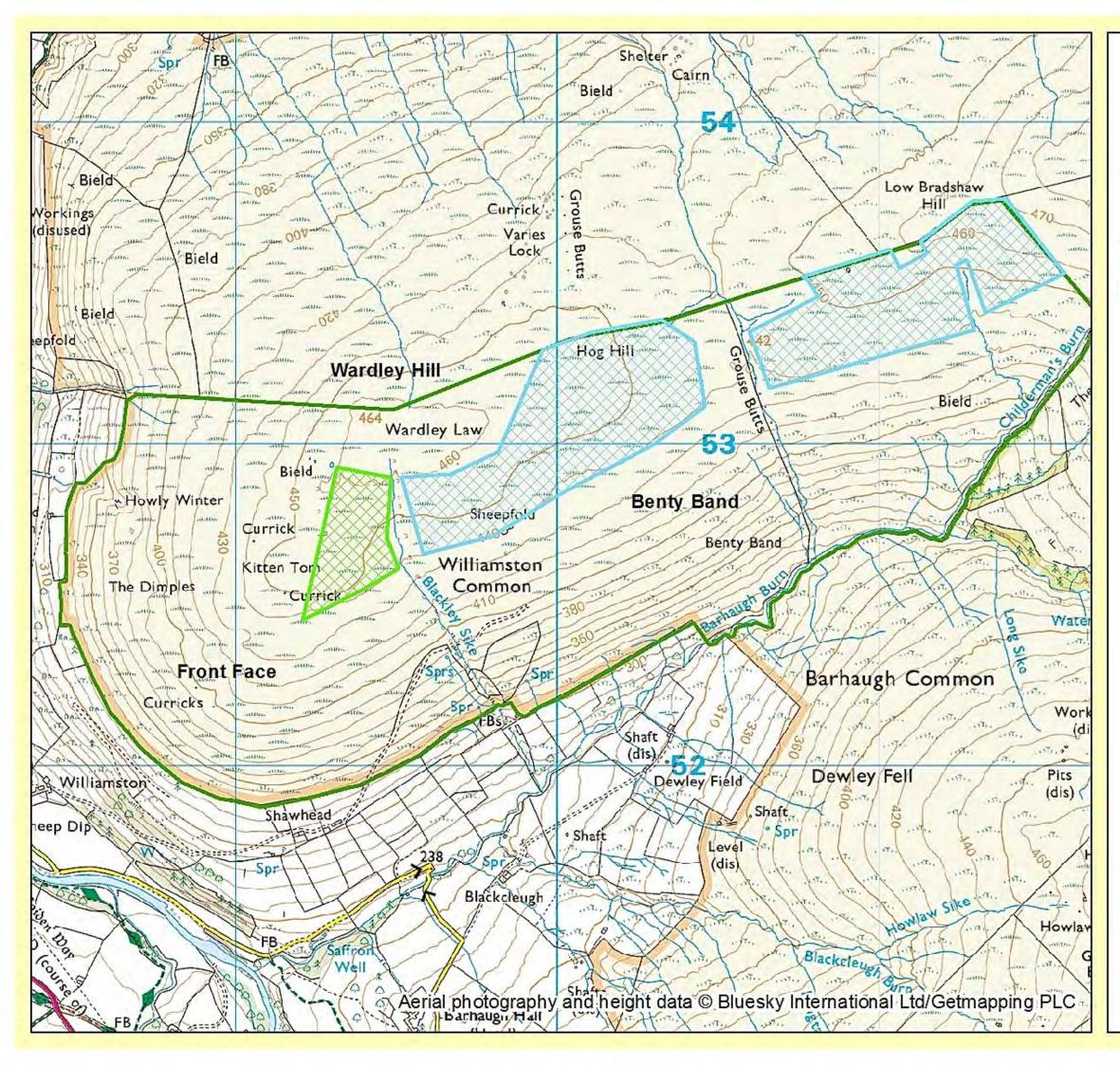
Boundary of Williamston Common





Scale (at A4): 1:16,500

© Crown copyright and database right 2016. Ordnance Survey 100022021. Map produced on DD/MM/2016 by Evidence Services, Natural England

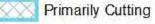


Map 6: Blanket Bog Restoration Areas

Legend

Technique

Burning or cutting



Boundary of Williamston common (1)



Scale (at A4): 1:15,738

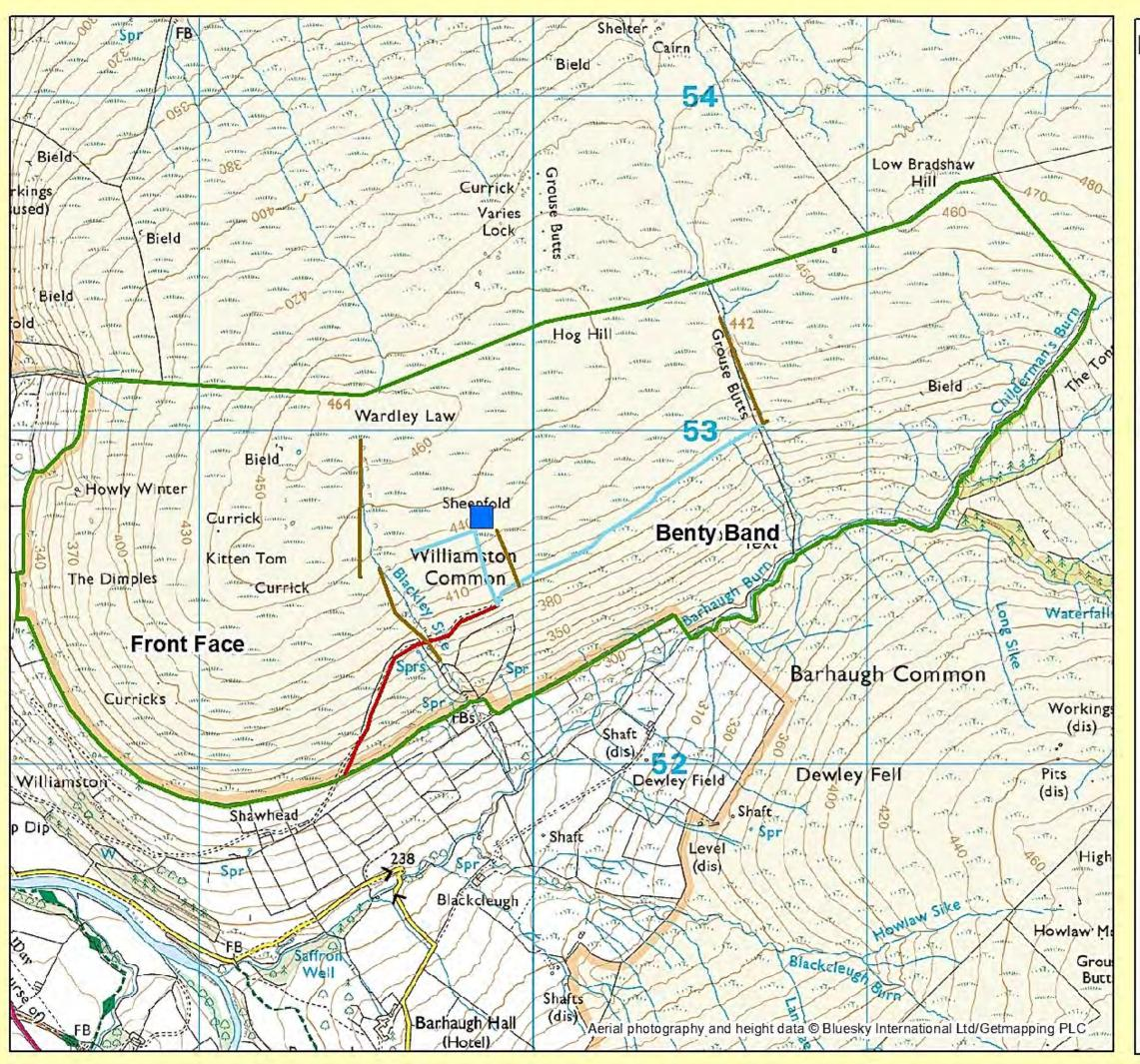
Map produced by [user name], [team]



Date: xx/xx/2016. Map Reference: xxxxxx

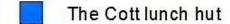
Contains, or is derived from, information

Contains, or is derived from, information supplied by Ordnance Survey. © Crown copyright and database rights 2016.
Ordnance Survey 100022021.



Map 2: Access track, lines of grouse butts and lunch hut

Legend



Grouse butts

vehicles

VEHICLES

- Surfaced

Unsurfaced

Boundary of Williamston common (1)





Scale (at A4): 1:16,000

© Crown copyright and database right 2016. Ordnance Survey 100022021. Map produced on DD/MM/2016 by Evidence Services, Natural England