## Identification of Functionally Linked Land supporting SPA waterbirds in the North West of England

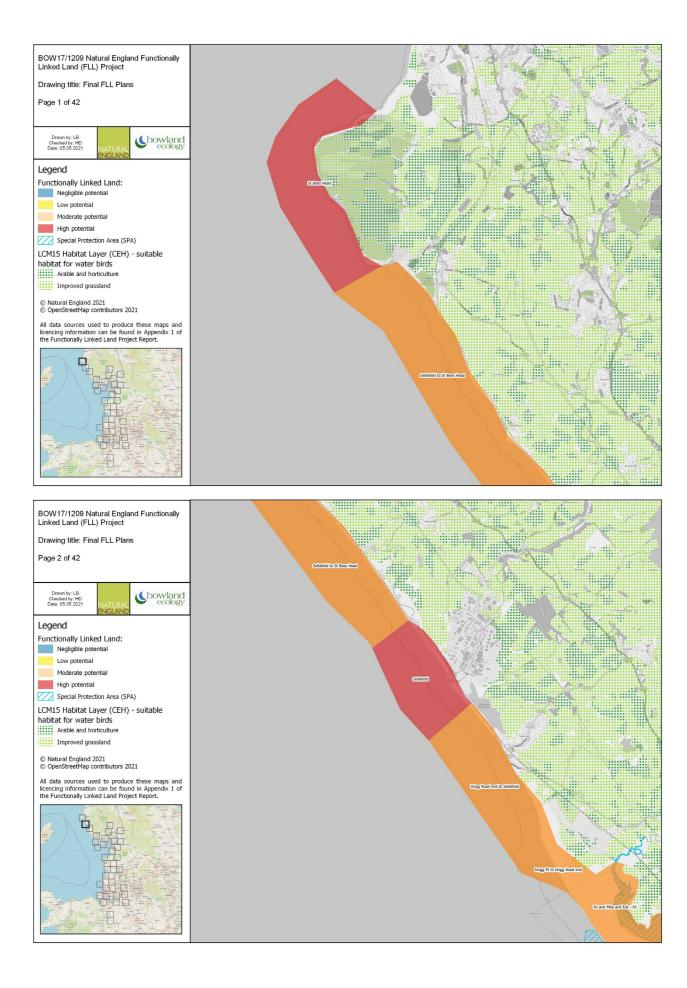
## Appendix 9 – Functionally Linked Maps (datasets combined)

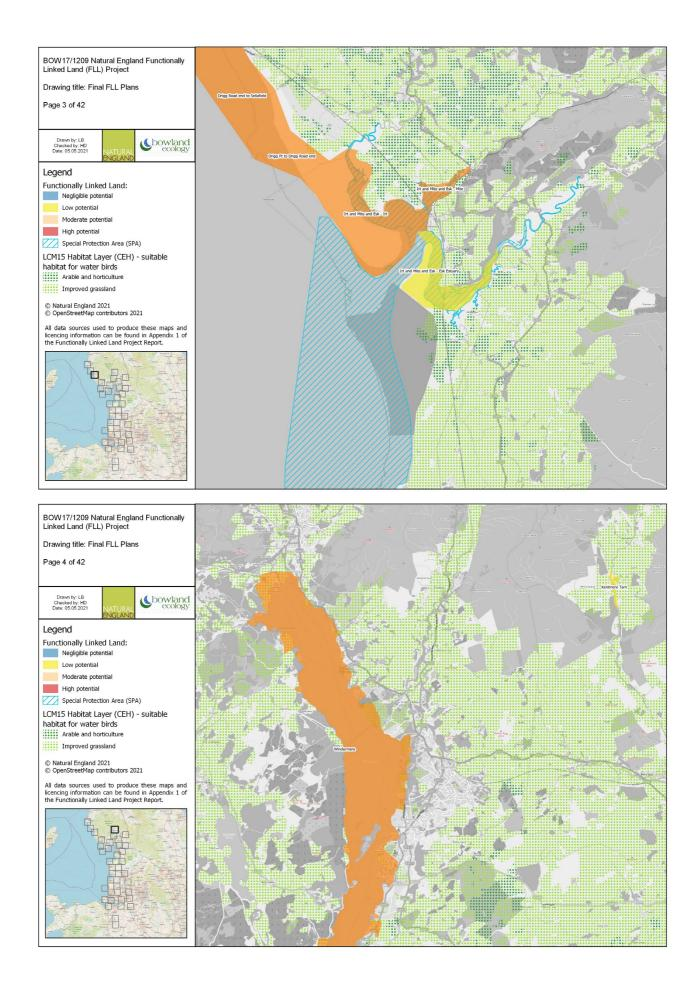
First published October 2021

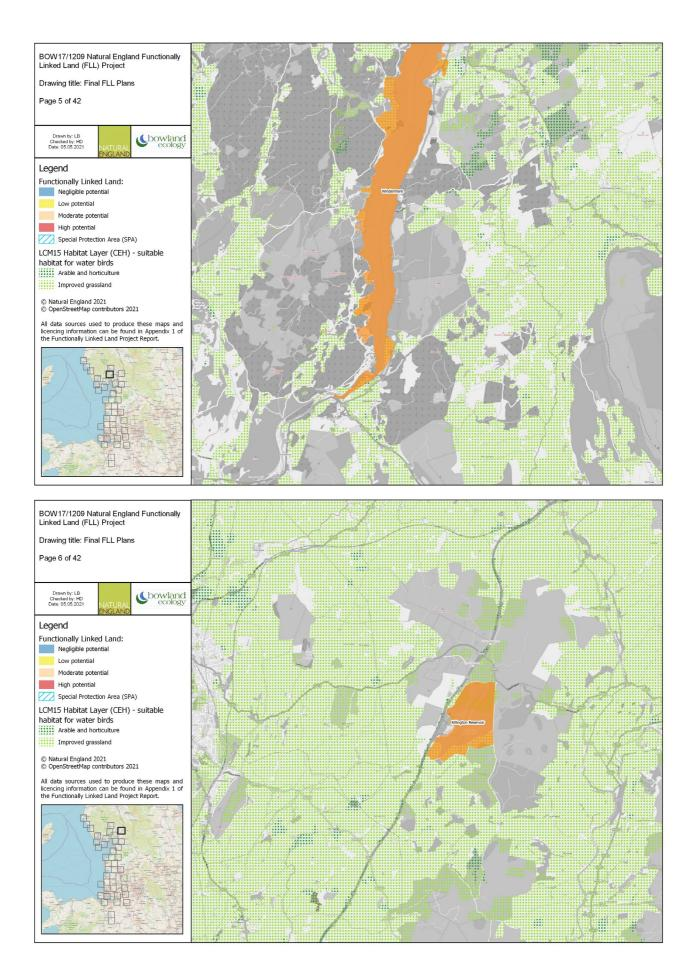
Natural England Commissioned Report NECR361

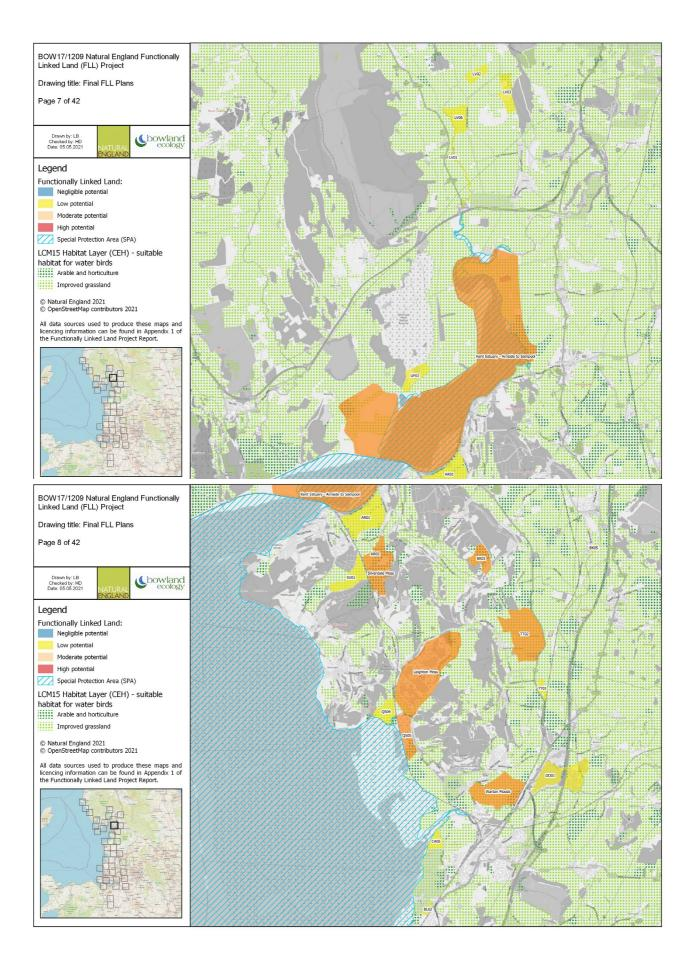


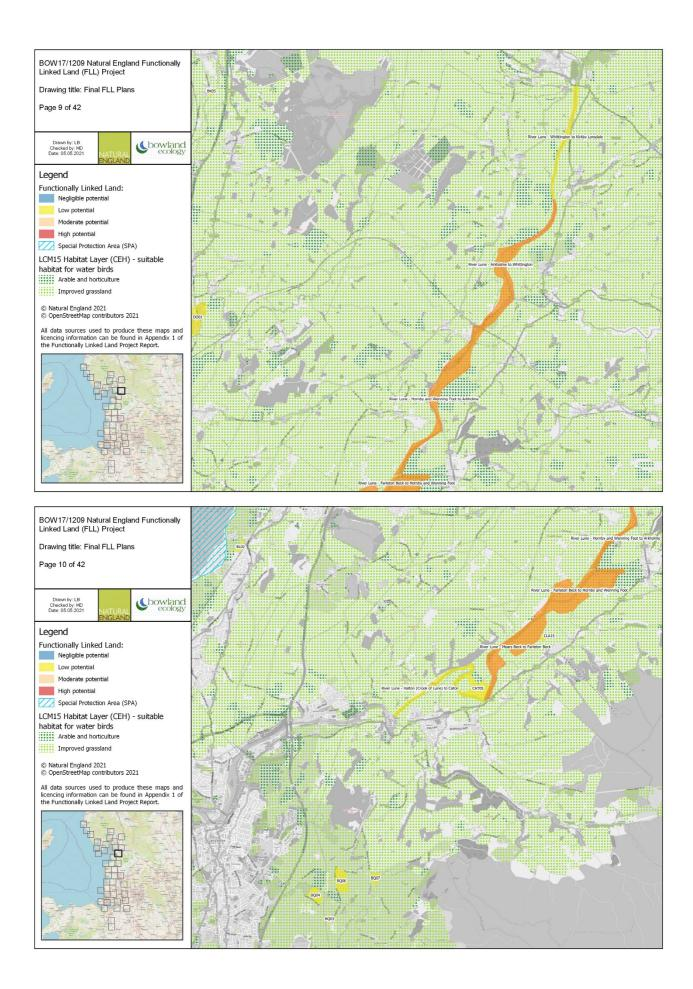
www.gov.uk/natural-england

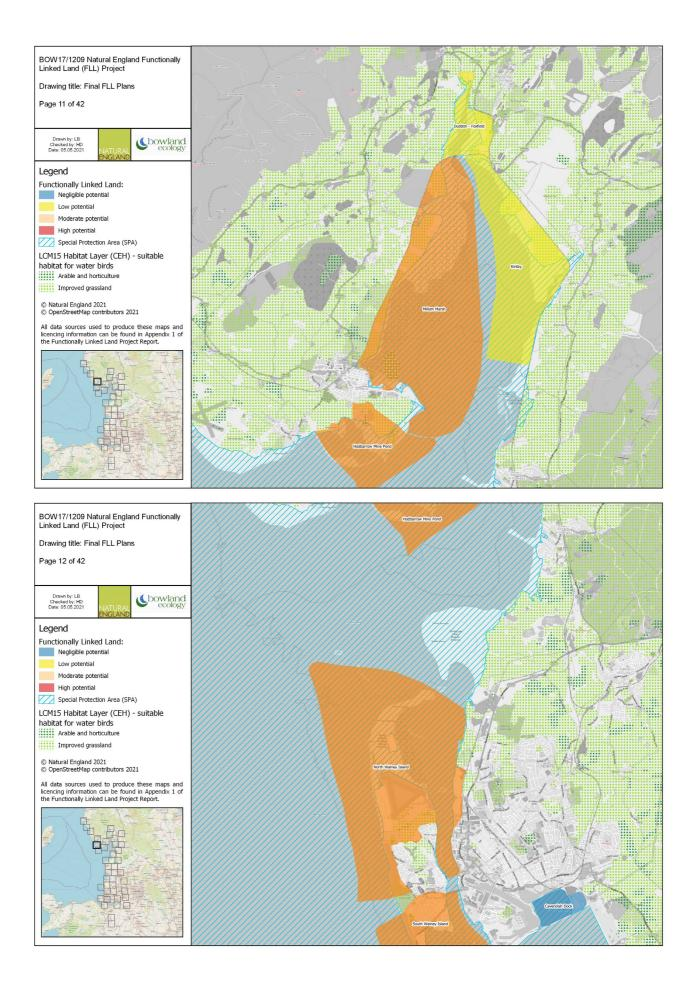


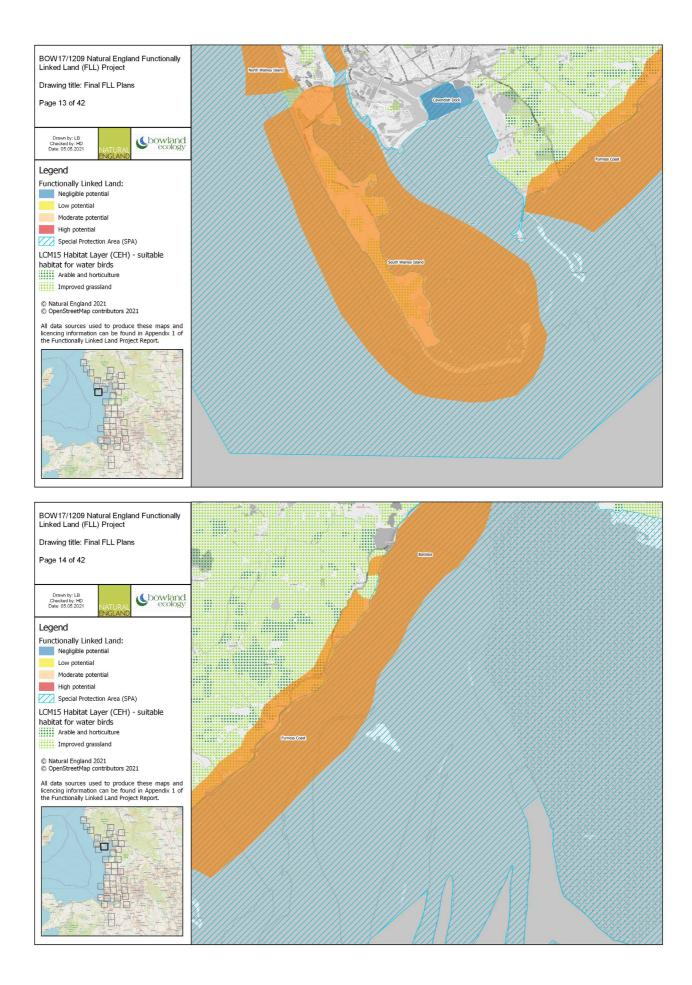


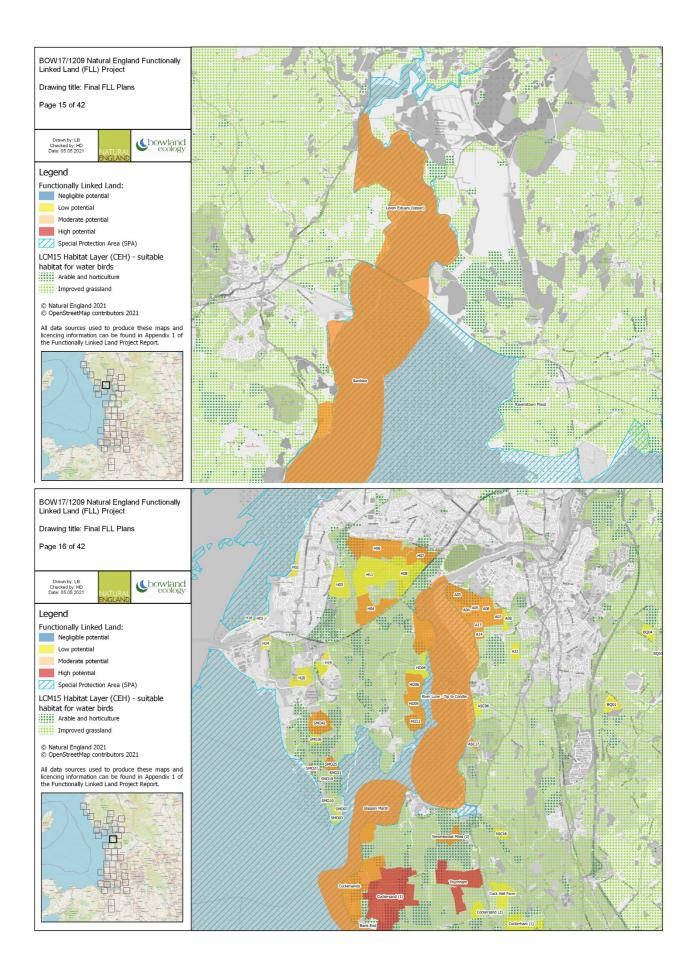


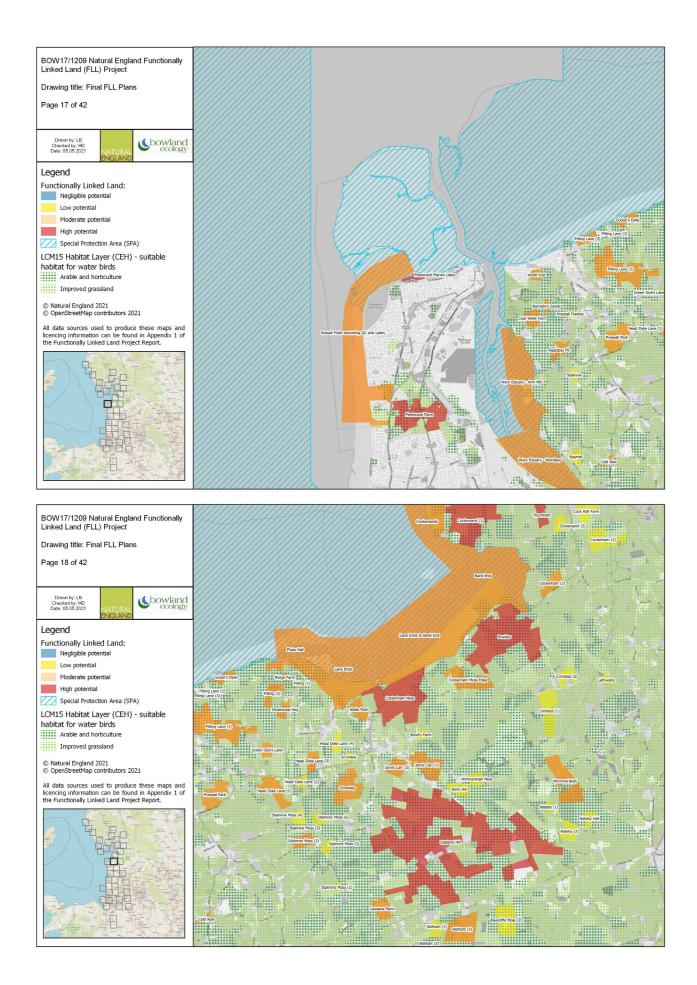


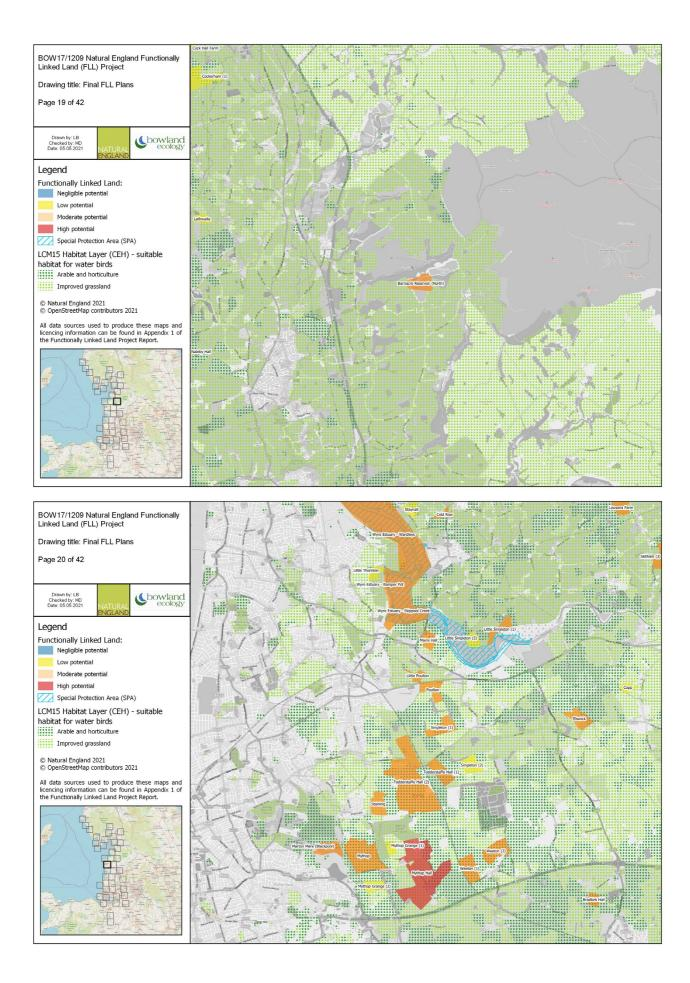


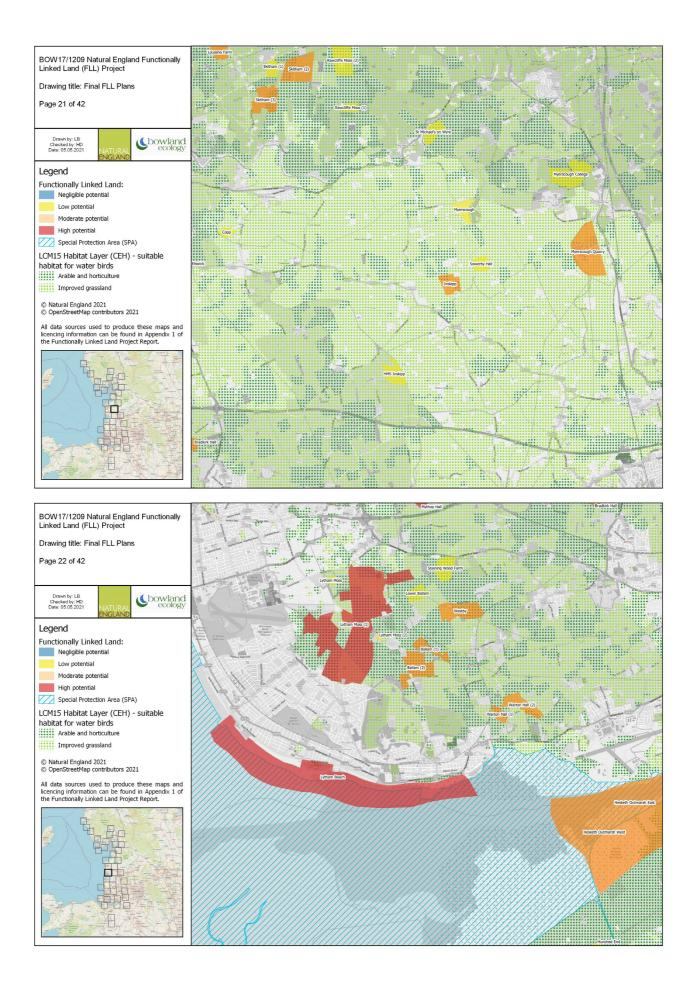


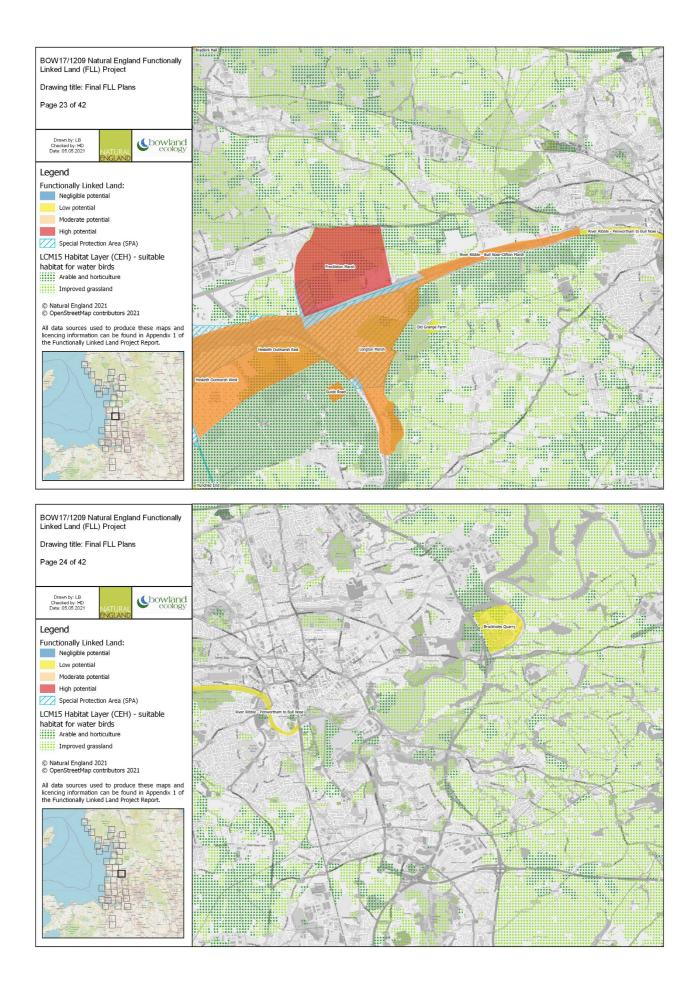




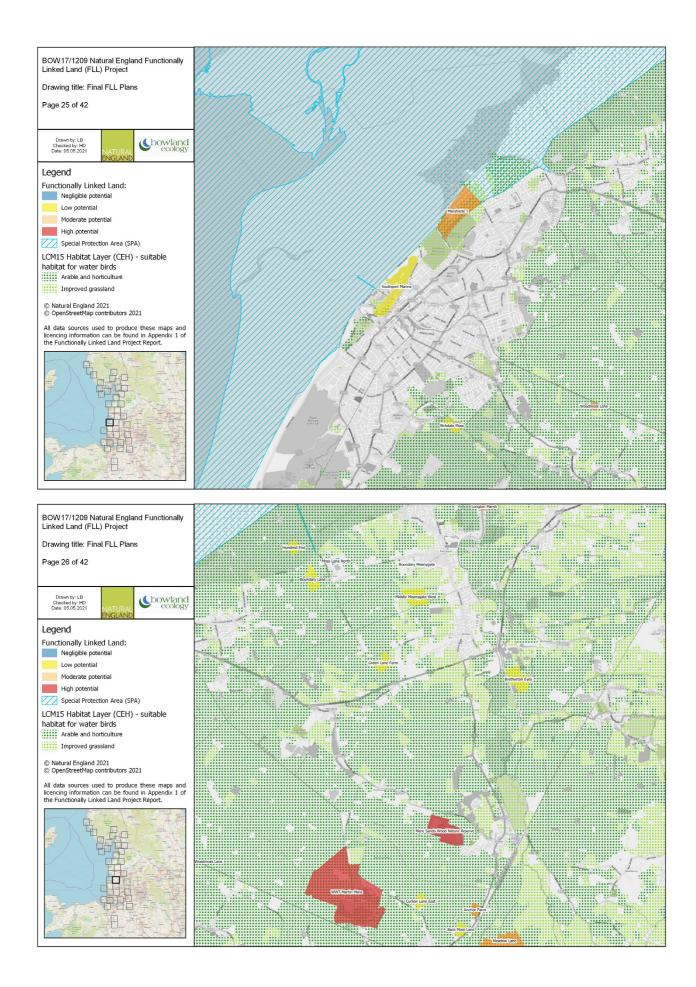


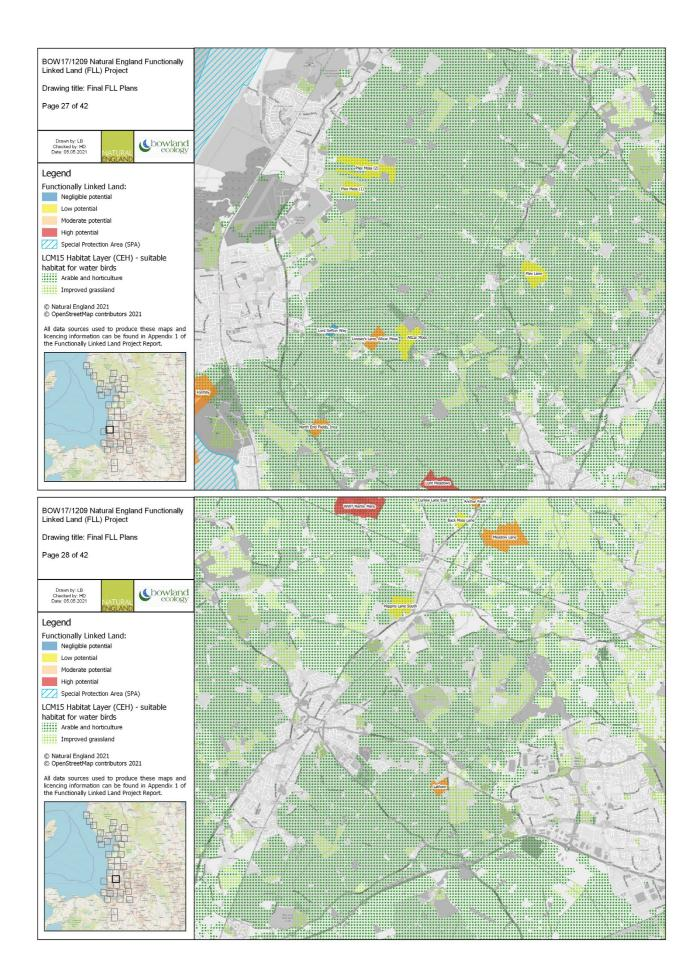


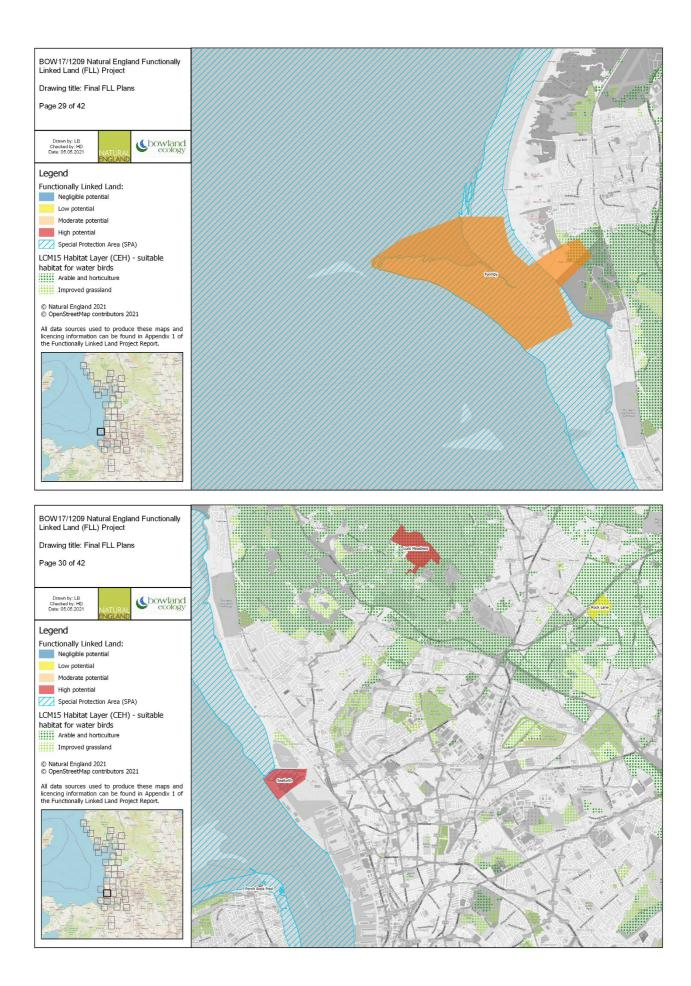


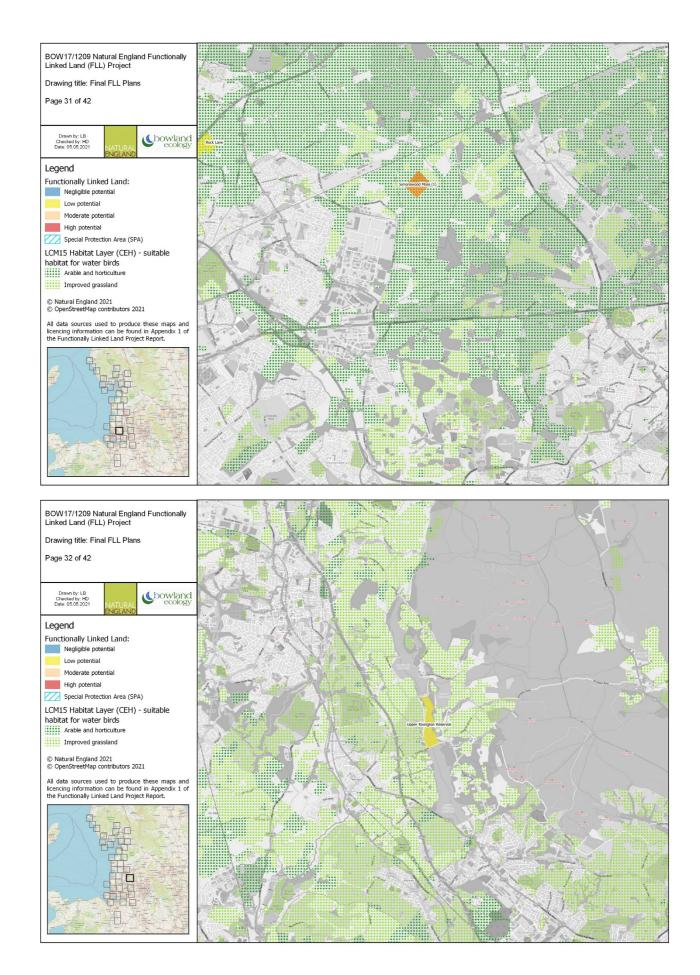


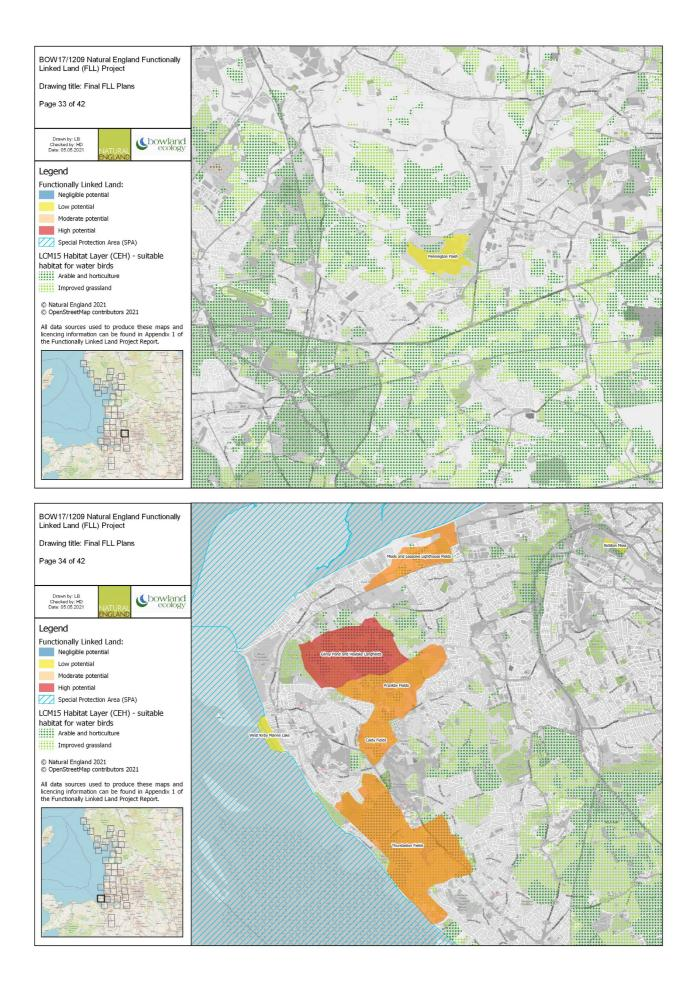
Identification of Functionally Linked Land supporting SPA waterbirds in the North West of England

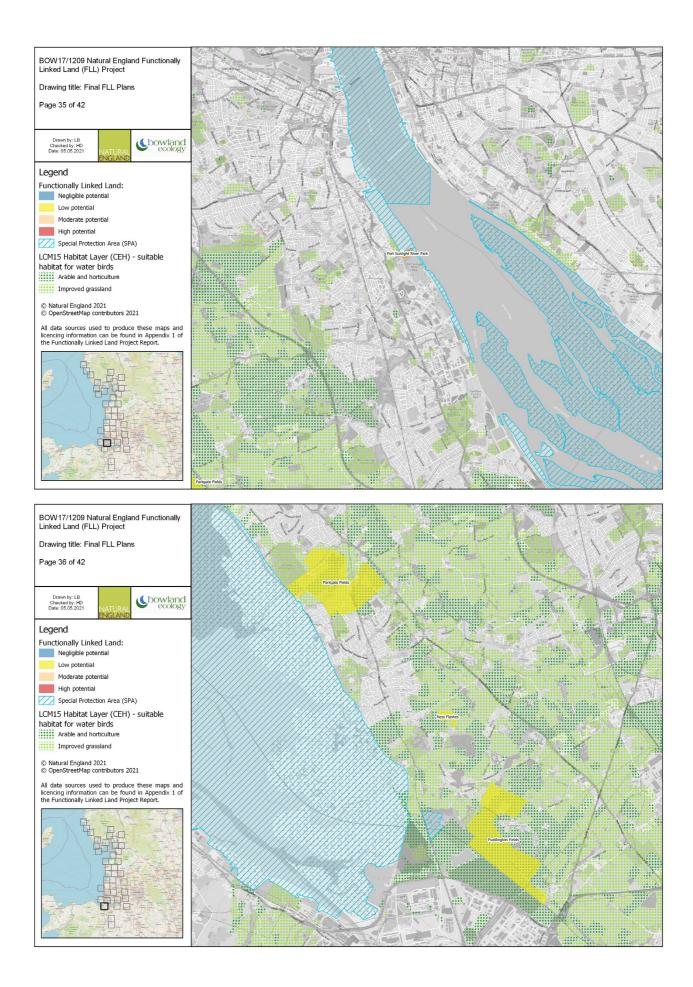


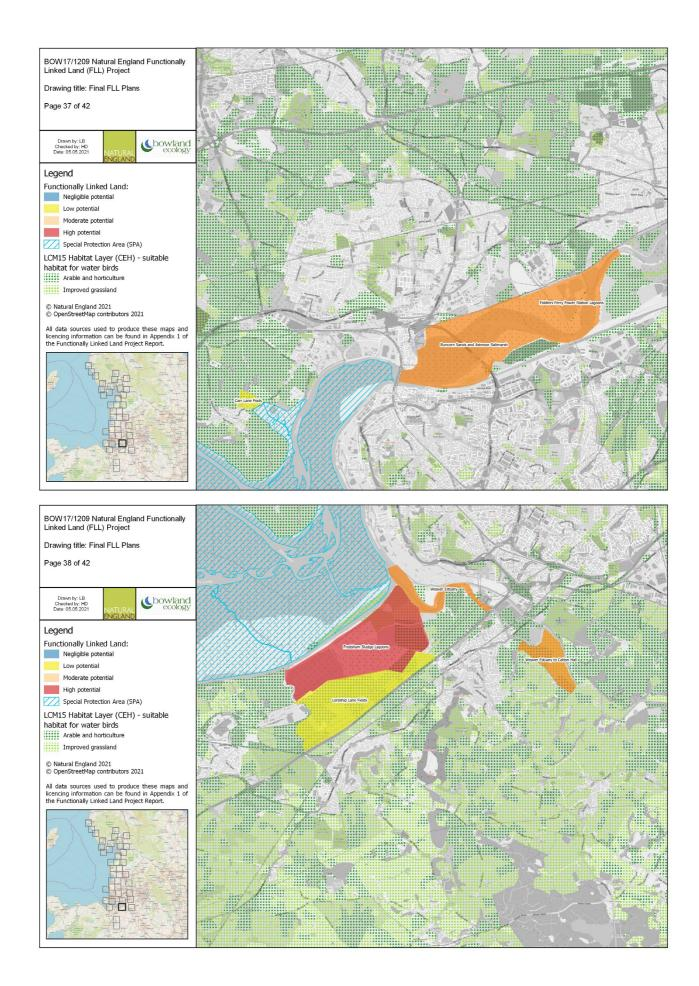


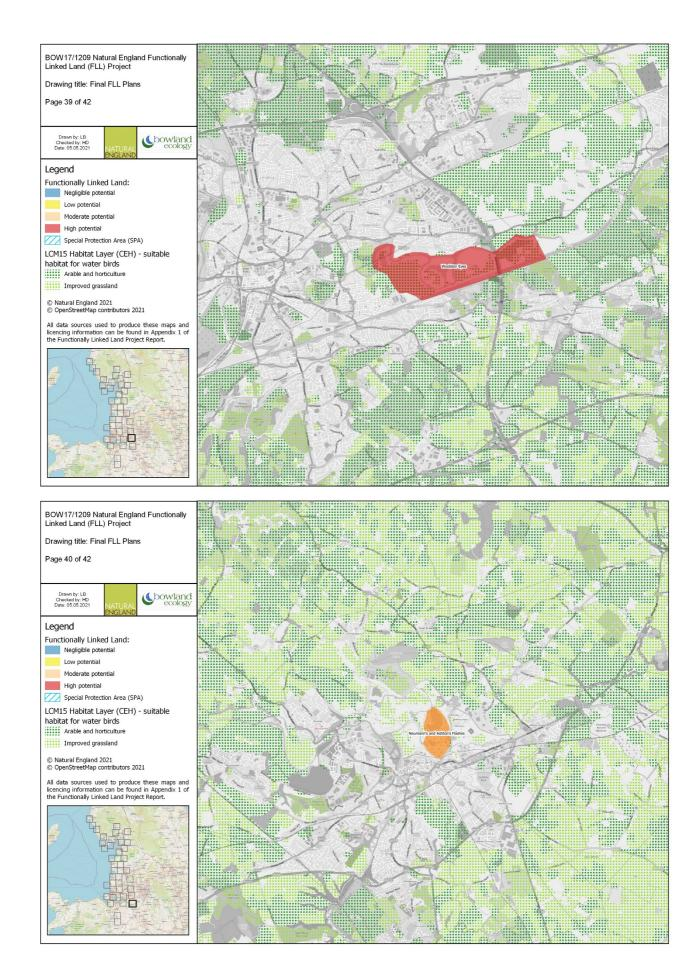


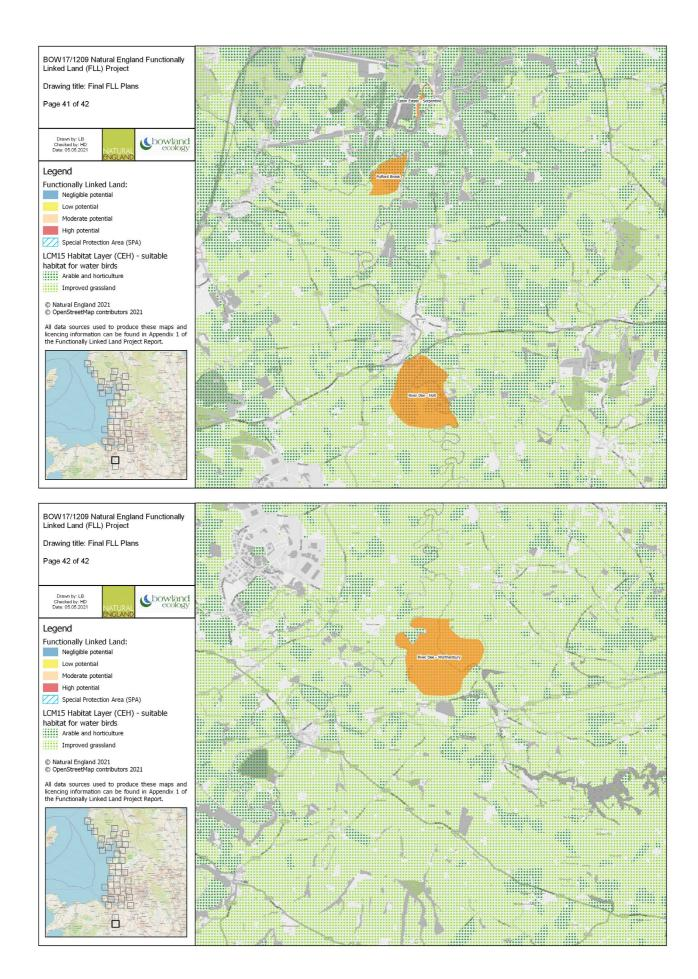












Natural England is here to secure a healthy natural environment for people to enjoy, where wildlife is protected and England's traditional landscapes are safeguarded for future generations.

Natural England publications are available as accessible pdfs from www.gov.uk/natural-england.

Should an alternative format of this publication be required, please contact our enquiries line for more information: 0300 060 3900 or email enquiries@naturalengland.org.uk.

ISBN 978-1-78354-885-9 Catalogue code: NECR361 This publication is published by Natural England under the Open Government Licence v3.0 for public sector information. You are encouraged to use, and reuse, information subject to certain conditions. For details of the licence visit www.nationalarchives.gov.uk/doc/opengovernment-licence/version/3.

Please note: Natural England photographs are only available for noncommercial purposes. For information regarding the use of maps or data visit www.gov.uk/how-to-access-naturalenglands-maps-and-data.

© Natural England 2021

