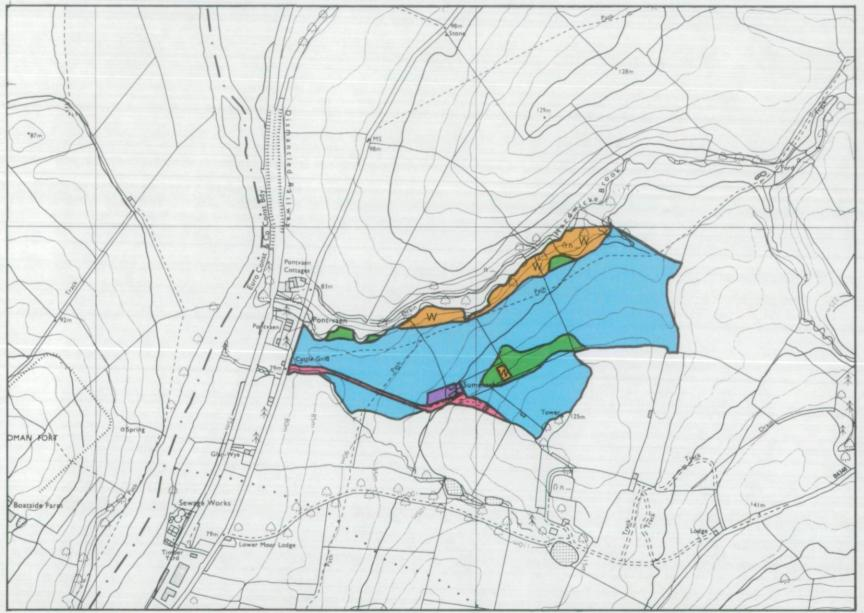
AGRICULTURAL LAND CLASSIFICATION

PROPOSED GOLF COURSE DEVELOPMENT AT SUMMERHILL FARM, HAY ON WYE




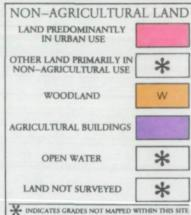
ADAS

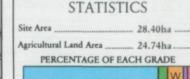



Ordnance Survey maps reproduced with the permission of the controller, HMSO. © Crown Copyright Reserved 1992

This map is accurate only at base map scale. Any enlargement would be misleading.









Map Produced by The Cartographic Unit, Wolverhampton Statutory Unit.

