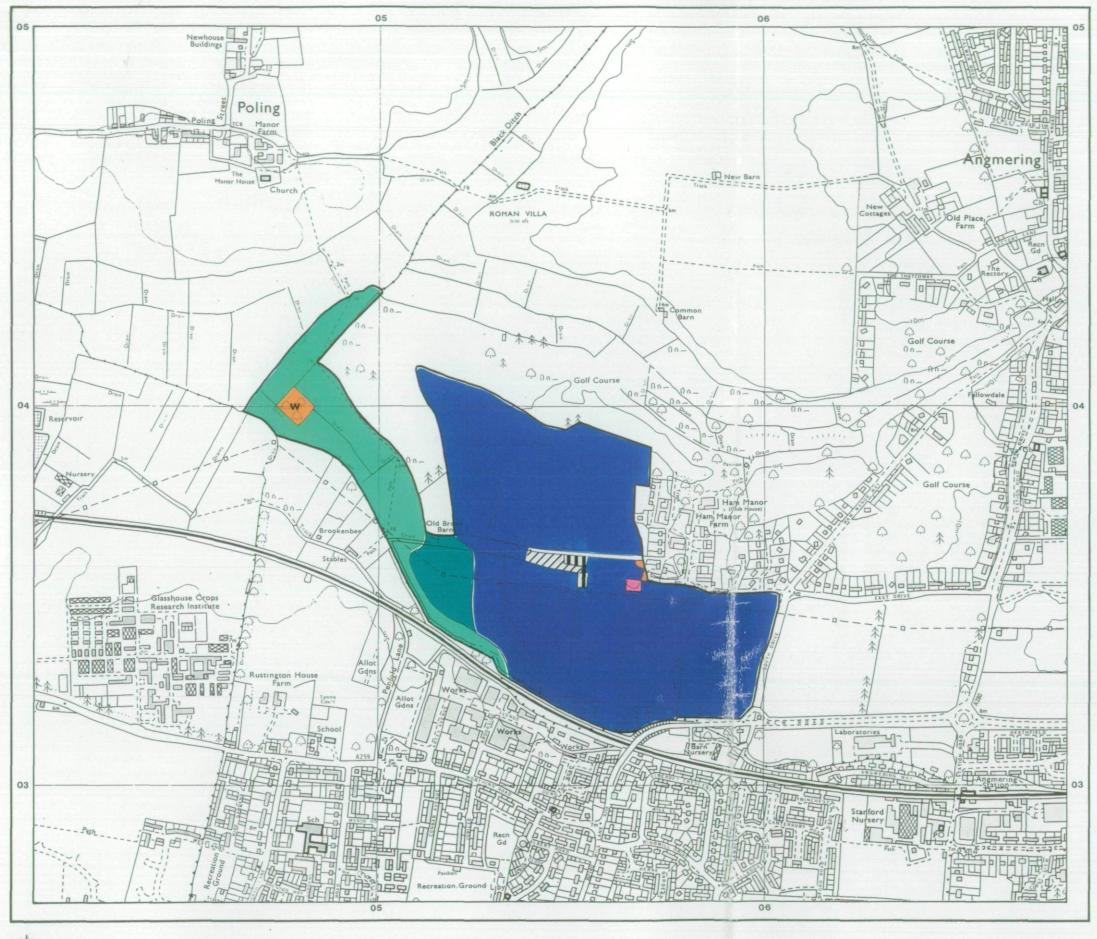
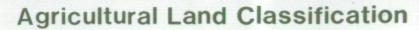
Ham Manor, Angmering





AGRICULTURAL LAND

Grade	Quality	Area		% of Total
Grade 1	excellent	44.84	ha	76 %
Grade 2 Not present	very good		ha	%
Grade 3a	good	2.83	ha	5 %
Grade 3b	moderate	11.33	ha	19%
Grade 4 Not present	poor		ha	%
Grade 5 Not present	very poor		ha	%
Total area of agricultural land		59.00	ha	

NON-AGRICULTURAL LAND

Land predominantly in urban use

Land in non-agricultural use

Total area of site

Agricultural buildings

Woodland

Not surveyed

60.78 ha

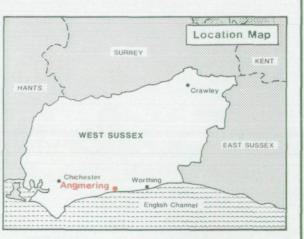
For further information consult "Agricultural Land Classification of England and Wales (Revised guidelines and criteria for grading the quality of agricultural land)", M.A.F.F., 1988.

SOURCE MAPS

0.S. 1:10,000

TQ 00 SE

TQ 00 SW



Surveyed by the Resource Planning Group November 1988 Map compiled and produced by the Cartographic Unit, Farm and Countryside Service, South East Region, Reading. Reference no. 4202/50/88

Ordnance Survey information reproduced with the sanction of the Controller, H.M.S.O.

Reproduction of this map in whole or in part is prohibited without the prior permission of M.A.F.F.

This map is accurate only at the scale shown.





Ham Manor, Angmering

Poling ingmering •66 •39 •53 • 38 •25 **22** •17

Location of Auger Borings

5 Auger boring

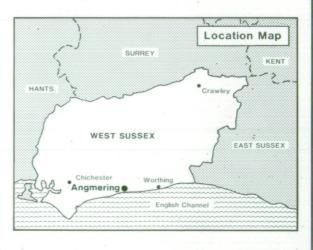
2 Profile pit

Not surveyed

Surveyed by the Resource Planning Group November 1988 Map compiled and produced by the Cartographic Unit, Farm and Countryside Service, South East Region, Reading.

Reference no. 4202/50/88

SOURCE MAPS O.S. 110,000 TQ 00 SE TQ 00 SW



Ordnance Survey information reproduced with the sanction of the Controller, H.M.S.O.

Reproduction of this map in whole or in part is prohibited without the prior permission of M.A.F.F.

This map is accurate only at the scale shown.

