


Inner Dowsing, Race Bank and North Ridge candidate Special Area of Conservation

Formal advice under Regulation 35(3) of The Conservation of Habitats and Species Regulations 2010 (as amended), and Regulation 18 of The Offshore Marine Conservation Regulations (Natural Habitats, &c.) Regulations 2007 (as amended)



© Francis Bunker / JNCC

Version 4.0 (January 2013)

Document version control

Version	Amendments made	Issued to and date
InnerDowsingandRaceBa		JNCC
nk_ConservationObjectiv		Committee
es+AdviceonOperations_		(February 2009). Informal
1.0.doc		dialogue
InnerDowsingandRaceBa	Minor edits to all sections including	Internal draft only. Formal
nk_ConservationObjectiv	conservation objectives and advice on	consultation November-
es+AdviceonOperations_	operations.	August 2010
1.1.doc. 3 June 2009		3
InnerDowsingandRaceBa	Further edits to all sections including	Internal only.
nk_ConservationObjectiv	conservation objectives and advice on	,
es+AdviceonOperations_	operations. Revised maps included,	
1.2.doc. 16 June 2009	alterations to appendices.	
InnerDowsingandRaceBa	Revisions to Chapter 1 and other minor	September 2009
nk_ConservationObjectiv	amendments.	·
es+AdviceonOperations_		
2.0.doc. 2 September		
2009.		
InnerDowsingandRaceBa	Change of status from dSAC to pSAC for	November 2009
nk_ConservationObjectiv	formal consultation	
es+AdviceonOperations_		
3.0.doc. 10 November		
2009.		
InnerDowsingandRaceBa	Change of status from pSAC to cSAC	Dialogue with Relevant
nk_ConservationObjectiv		Authorities January 2011
es+AdviceonOperations_		
5.0.doc		
25 January 2011	le thus reversion to version 1	
Formal advice under	Change of document name in line with	Internal. March 2011
Regulation 35 document:	Lyme Bay Reg 35 package. General format	
IDRBNR_2011_03-14	and content changes relating to new best	
version 1.0.doc	practice.	
Formal advice under	Cross referenced with HHW and further	HHW/IDRBNR cross-
Regulation 35 document:	edits completed relating to wording and	referenced and version of
IDRBNR_2011_03-29	specifics including much work on sensitivity	IDRBNR sent out via email
version 1.1_jb_ss_	tables and biotope review.	to NE evidence team
		7/4/2011 with list of
		questions. April 2011
Formal advice under	After workshop and evidence comments	further questions sent to NE
Regulation 35 document:	incorporated evidence teams comments.	evidence team by email.
IDRBNR_ConObj_2011_		21/4/2011
04-20 version		
1.2_jb_ss_cp_ir.doc	Dead and and successful 1.4.1	Contto Nativity
Formal advice under	Proof read and cross referenced further	Sent to Natural England
Regulation 35 document:	with other sites. Main additions to	Senior Adviser for Southern
IDRBNR_ConObj_2011_	favourable condition table. Added Evidence	North Seas for comment.
06version	QC suggested edits and info.	13/6/2011
1.3_jb_ss_cp_ir_ss.doc	Final areas reference performed	Notural England oxidence
Formal advice under	Final cross reference performed.	Natural England evidence
Regulation 35 document: IDRBNR_Reg		and Responsible Senior Adviser. 4/8/2011
35Advice_2011_08versio		AUVISCI. 4/0/2011
n 1.4.doc		
11 1.4.400		

Formal advice under Regulation 35 document: IDRBNR_Reg 35Advice_2011_08versio n 1.5.doc		August 2011
Formal advice under Regulation 35 document: IDRBNR_Reg35Advice_2 012_05_version 1.6.doc	After JNCC comments (see Comments_log_Apr_Aug2012). Pagination corrected	RSA (Natural England) May 2012
Formal advice under Regulation 35 document: IDRBNR_Reg35Advice_2 012_06_version 1.7.doc	Introduction amendments. NE contact email.	June 2012
Formal advice under Regulation 35 document: IDRBNR_Reg35Advice_2 012_07_version 1.8.doc	5.1/5.2 additional text on Sensitivity and Exposure	July 2012
Formal advice under Regulation 35 document: IDRBNR_Reg35 Advice_2012_07_version 1.9.doc	Revisions to text. 3.2.4 CO for sandbanks changed to 'restore'. 3.2.5 CO for Sab reef changed to 'restore'. Additional Section 5.3 – Risk Assessment. Revision of Appendix D. Insert new Appendix F (Risk). Deletion of Appendix G (Limitations of CEFAS assessments)	RSA (Natural England and JNCC) and Natural England Principle and Senior Environmental Specialists for QA July 2012
Formal advice under Regulation 35 document: IDRBNR_Reg35 Advice_2012_08_version 1.10.doc	Revisions according to QA comments by NE	August 2012
Formal advice under Regulation 35 document: IDRBNR_Reg35 Advice_2012_08_version 1.11.doc	Additional revisions according to QA comments by JNCC	Natural England and JNCC SRO's for Conservation Advice for sign off for informal dialogue. August 2012
Formal advice under Regulation 35 document: IDRBNR_Reg35 Advice_2012_09_version 2.0.doc	Typographical amendments following sign off for informal dialogue. Revision of para on Conservation Adviser review.	Dialogue with Relevant and Competent Authorities. September 2012
Formal advice under Regulation 35 document: IDRBNR_Reg35 Advice_2012_10_version 2.1.doc	Revisions following Dialogue with Relevant and Competent Authorities. See Reg 35 RA Dialogue comments summary.doc	RSA (Natural England) and Natural England Principle Environmental Specialist for QA October 2012
Formal advice under Regulation 35 document: IDRBNR_Reg35 Advice_2012_10_version 3.0.doc	Revisions following Dialogue with Relevant and Competent Authorities. See Reg 35 RA Dialogue comments summary.doc	Natural England and JNCC SRO's for Conservation Advice for final sign off. October 2012
Formal advice under Regulation 35 document: IDRBNR_Reg 35Advice_Final version_4.0.docx	Updates following SRO comments	Public release March 2013

Further information

Please return comments or queries to:

Joint Nature Conservation Committee

Offshore SAC Management Adviser Marine Protected Sites Team Joint Nature Conservation Committee Monkstone House Peterborough PE1 1JY

Email: offshore@incc.gov.uk
Tel: +44 (0)1733 562626
Fax: +44 (0)1733 555948
Website: www.jncc.gov.uk

Natural England

Michael Meadows Natural England Dragonfly House 2 Gilders Way Norwich NR3 1UB

Email: SNS_N2K@naturalengland.org.uk

Tel: +44 (0) 300 060 1045 Fax: +44 (0) 300 060 1991

Website: http://www.naturalengland.org.uk

Summary of Conservation Objectives and Advice on Operations for Inner Dowsing, Race Bank and North Ridge candidate Special Area of Conservation (cSAC)

This advice is based on information on the SAC presented in Natural England (NE)/Joint Nature Conservation Committee's (JNCC) 'Inner Dowsing, Race Bank and North Ridge: SAC Selection Assessment' (v5.0 August 2010). These Conservation Objectives and Advice on Operations are site- and feature-specific, and have been developed using best available scientific information and expert interpretation as at October 2012. The advice is generated through a broad grading of sensitivity and exposure of site interest features to physical, chemical and biological pressures associated with human activity. Sensitivity and exposure ratings have been combined to give a measure of the vulnerability of an interest feature to operations which may cause damage or deterioration, and which may therefore require management action.

The Conservation Objective for the Inner Dowsing, Race Bank and North Ridge SAC is to maintain or restore the habitat Annex 1 Sandbanks which are slightly covered by seawater all the time in Favourable Condition, and the habitat Annex I reef in Favourable Condition.

The exact impact of any operation will be dependent upon the nature, scale, location and timing of events. This advice on operations for the Inner Dowsing, Race Bank and North Ridge site will be kept under review and will be periodically updated to reflect new evidence that suggests changes in condition or improves information on sensitivity and exposure.

Management actions should enable the biological communities associated with the Inner Dowsing, Race Bank and North Ridge to achieve Favourable Condition. This will require assessment and management of human activities likely to affect the feature adversely, and of activities likely to impact natural environmental quality and environmental processes upon which the features are dependent.

There is a lack of detailed information on levels of exposure to human activities and their ecological impact on the feature at this site. JNCC are currently developing knowledge on pressures and their effects on features. This information will be used to assess and monitor favourable condition of Annex 1 features at this offshore SAC.

The Inner Dowsing, Race Bank and North Ridge sandbank and reef features are currently vulnerable to:

- Physical loss by removal (aggregate dredging) and obstruction (oil, gas and windfarm infrastructure) (moderate level –sandbank; high level-reef)
- Physical damage by surface and shallow abrasion (demersal fishing, aggregate dredging) (moderate level – sandbank, high level-reef)

The features are also sensitive to further pressures, outlined in Appendix E.

Therefore to fulfil the conservation objectives for these Annex I features, the Competent Authorities for this area are advised to manage human activities within their remit such that they do not result in deterioration or disturbance of the site's features from the pressures outlined above.

As demersal fishing is not subject to prior authorisation or licensing, this pressure is currently considered to pose a high risk of damage to the sandbank and reef habitats.

Inner Dowsing, Race Bank and North Ridge candidate Special Area of Conservation

Formal advice under Regulation 35(3) of The Conservation of Habitats and Species Regulations 2010 (as amended), and Regulation 18 of The Offshore Marine Conservation Regulations (Natural Habitats, &c.) Regulations 2007 (as amended

Contents

Summary of Conservation Objectives and Advice on Operations

- 1. Introduction
- 2. Roles and responsibilities
 - 2.1 The role of Natural England and JNCC
 - 2.2 The role of Relevant and Competent Authorities
 - 2.2.1 Inshore
 - 2.2.2 Offshore
 - 2.2.3 Activity outside the control of Relevant /Competent Authorities
 - 2.3 The role of conservation objectives
 - 2.4 The role of advice on operations
 - 2.5 Precautionary principle
- Conservation objectives
 - 3.1 Background to conservation objectives
 - 3.2 The Inner Dowsing, Race Bank and North Ridge cSAC conservation objectives
 - 3.2.1 Site features
 - 3.2.2 Sandbanks which are slightly covered by seawater all the time
 - 3.2.3 Key sandbank sub-features of Inner Dowsing, Race Bank and North Ridge cSAC
 - 3.2.4 The formal conservation objectives for Annex 1 Sandbanks slightly covered by seawater all the time
 - 3.2.5 Reef (Sabellaria spinulosa reefs)
 - 3.2.6 The formal conservation objective for Annex 1 Sabellaria spinulosa reef
 - 3.3 Background to favourable condition tables
- 4. Advice on operations
 - 4.1 Background
 - 4.2 Purpose of advice
 - 4.3 Methods for assessment

- 4.3.1 Sensitivity assessment
- 4.3.2 Exposure assessment
- 4.3.3 Vulnerability assessment
- 4.4 Update and review of advice
- Specific advice on operations for the Inner Dowsing, Race Bank and North Ridge cSAC
 - 5.1 Sandbanks which are slightly covered by seawater all the time
 - 5.1.1 Physical loss
 - 5.1.2 Physical damage
 - 5.1.3 Toxic contamination
 - 5.1.4 Non-toxic contamination
 - 5.1.5 Biological disturbance
 - 5.2 Sabellaria spinulosa reefs
 - 5.2.1 Physical loss
 - 5.2.2 Physical damage
 - 5.2.3 Non-toxic contamination
 - 5.2.4 Biological disturbance
 - 5.3 Risk Assessment

Appendix A	Favourable Condition Table for Inner Dowsing, Race Bank a	and
		-

North Ridge cSAC

Appendix B Map showing known location of interest features of Inner

Dowsing, Race Bank and North Ridge cSAC

Appendix C Methods deriving vulnerability

Appendix D Summary of operations which may cause deterioration or

disturbance to Inner Dowsing, Race Bank and North Ridge

cSAC

Appendix E Assessment of the relative vulnerability of interest features and

sub-features of Inner Dowsing, Race Bank and North Ridge

cSAC to different categories of operations

Appendix F Risk of damage to Inner Dowsing, Race Bank and North Ridge

Sabellaria Reefs from current or planned activities

Appendix G Biotopes used to determine site sensitivity

1. Introduction

Inner Dowsing, Race Bank and North Ridge was formally submitted by Government to the European Commission as a candidate Special Area of Conservation (cSAC) on 20 August 2010. The Inner Dowsing, Race Bank and North Ridge cSAC is with the European Commission awaiting 'moderation' (that is an assessment alongside all the other sites submitted by other Member States) for inclusion in the Natura 2000 network. If the European Commission approves the site, it becomes a Site of Community Importance and Government then has six years to designate it as a SAC. As a matter of Government policy, cSACs are afforded the same protection as Sites of Community Importance.

The Inner Dowsing, Race Bank and North Ridge cSAC is subject to full protection under the Habitats Directive¹. This directive is implemented by The Conservation of Habitats and Species Regulations 2010² (as amended) and the Offshore Marine Conservation Regulations (Natural Habitats, &c.) Regulations 2007 (as amended)³ (collectively referred to in this document as the 'Habitats Regulations'). Amongst other things, the Habitats Regulations place an obligation on Competent⁴ and Relevant⁵ Authorities⁶ to take measures to protect the sites from damage or deterioration.

This advice is given in fulfilment of the duty of Natural England and JNCC under Regulations $35(3)^7$, and 18^8 of the respective Habitats Regulations (referred to in this document as "Regulation 35/18 advice"), to provide Relevant and Competent Authorities as to (a) the conservation objectives for Inner Dowsing, Race Bank and North Ridge: and (b) any operations which may cause deterioration of natural habitats or the habitats of species, or disturbance of species, for which the Inner Dowsing, Race Bank and North Ridge cSAC has been designated.

This advice constitutes one element of NE's/JNCC's advisory role in relation to this site. The current information must be used by Relevant Authorities⁹ to explore and put in place management measures (if required), and by Competent Authorities¹⁰ to fulfil their duties under the Habitats Regulations in making the necessary determinations on the impact of activities on the site. Developers may also use this advice when operating within a site, and when providing information to Revelant/Competent Authorities as part of an application for for new plans and projects. However, should Relevant or Competent Authorities or others require any further advice, they are not limited to taking account of the formal conservation advice contained here, and would be expected to make further enquiries as required in order to make determinations or implement management measures. Further information/reference should be made to the Selection Assessment Document¹¹ for the Inner Dowsing, Race Bank and North Ridge cSAC.

An independent review of Natural England's marine SAC selection process carried out in 2011 made a number of recommendations as to how Defra and Natural England should

Page **8** of **50**

¹ Council Directive 92/43/EEC of 21 May 1992 on the conservation of natural habitats and of wild fauna and flora

http://www.legislation.gov.uk/uksi/2010/490/contents/made

http://www.legislation.gov.uk/uksi/2007/1842/contents/made

⁴ <u>as defined under Regulation 6 of The Conservation of Habitats and Species Regulations 2010 and Regulations 5 & 6 of the Offshore Marine Conservation Regulations (Natural Habitats, &c.) Regulations 2007 (as amended)</u>

⁵ as defined under Regulation 6 of The Conservation of Habitats and Species Regulations 2010

⁶ as defined under Regulation 6 of The Conservation of Habitats and Species Regulations 2010

http://www.legislation.gov.uk/uksi/2010/490/regulation/35/made

⁸ http://www.legislation.gov.uk/uksi/2007/1842/regulation/18/made

⁹ as defined under Regulation 7 of The Conservation of Habitats and Species Regulations 2010

http://www.legislation.gov.uk/uksi/2007/1842/regulation/23/made

¹ http://www.naturalengland.org.uk/Images/IDRB-sad_tcm6-21638.pdf

modify their approach to future evidence based work¹². This resulted in Natural England adopting the Government Chief Scientific Adviser's (GCSA) guidelines on using evidence 13 through the development of a suite of Evidence Standards¹⁴. Implementation of these standards has included Natural England working with JNCC to develop a protocol¹⁵, which has been subject to independent expert review, setting out the processes and requirements for the development of conservation advice packages, to ensure that these fully comply with the GCSA's guidelines. Whilst the conservation advice provided here was developed prior to the finalisation of the protocol, it has been assessed for compliance with the protocol and a detailed report can be found on the Natural England website 16.

During 2011/12 Government instigated a review of the implementation of the Habitats and Wild Birds Directive. The review concluded that all conservation objectives (marine and terrestrial) should be up-to date, accessible and allow applicants to assess the impact of their proposed development against them. The report¹⁷ requested Natural England with JNCC to develop a new approach to improve the information contained in conservation objectives. Natural England and JNCC published their intended approach in June 2012, with Natural England committing to review and update its conservation objectives for all European Marine Sites to make them more definitive and explicit. We will be consulting with stakeholders on the approach, as well as how we can make our Regulation 35/18 advice more accessible and easier to use. The review of conservation advice will then begin in 2013 on a prioritised basis. We will use this review to update the advice contained within this document, to take account of new evidence that subsequently becomes available, and improved scientific understanding.

¹² http://www.defra.gov.uk/publications/files/pb13598-graham-bryce-independent-review-marine-sacs-110713.pdf http://www.bis.gov.uk/assets/goscience/docs/g/10-669-gcsa-guidelines-scientific-engineering-advice-policymaking.pdf

http://www.naturalengland.org.uk/ourwork/research/default.aspx
 http://www.naturalengland.org.uk/ourwork/marine/sacconsultation/default.aspx

http://www.defra.gov.uk/publications/files/pb13598-graham-bryce-independent-review-marine-sacs-110713.pdf

http://www.defra.gov.uk/publications/2012/03/22/pb13724-habitats-wild-birds-directives/

2. Roles and responsibilities

2.1 The role of Natural England and JNCC

The Inner Dowsing, Race Bank and North Ridge cSAC, as outlined in the SAC Selection Assessment Document¹⁸ (Version 5.0, 20 August 2010), prepared by Natural England and JNCC, lies across both English territorial waters and UK offshore waters.

The Conservation of Habitats and Species Regulations 2010 (as amended) transpose the Habitats Directive into law on land and in territorial waters of Great Britain (out to 12 nautical miles from the baseline). The Regulations give Natural England a statutory responsibility to advise Relevant and Competent Authorities on the conservation objectives and operations which may cause deterioration of natural habitats or the habitats of species, or disturbance of species for which the sites have been designated, for European marine sites in England.

The Offshore Marine Conservation (Natural Habitats &c.) Regulations 2007 (as amended) transpose the Habitats Directive into law for UK offshore waters (from 12 nautical miles from the coast out to 200 nm or the UK Continental Shelf). These Regulations give JNCC a statutory responsibility to advise Competent Authorities of the conservation objectives for offshore Special Areas of Conservation and to advise them of operations which may adversely affect the integrity of the site.

This advice is also required under the Offshore Petroleum Activities 2001 (Conservation of Habitats) Regulations (as amended); and the Marine Works (Environmental Impact Assessment) Regulations 2007 (as amended).

Natural England and JNCC will provide additional advice for each site to Relevant and Competent Authorities in order for them to fulfil their duties under the Habitats Regulations, for example when a Competent Authority wishes to assess the implications of any plans or projects on a cSAC, SAC, or Special Protection Area (SPA).

2.2 The role of Relevant and Competent Authorities

2.2.1 Inshore (0 – 12 nautical miles):

The Habitats Regulations require Relevant and Competent Authorities to exercise their functions so as to secure compliance with the Habitats Directive. A single management scheme, based on this advice, which the Relevant Authorities may draw up under Regulation 36¹⁹ of the Habitats Regulations would provide a framework for such a scheme. Relevant Authorities must, within their areas of competence, have regard to both direct and indirect effects on interest features of the site. This may include consideration of issues outside the boundary of the site.

2.2.2 Offshore (12 - 200 nautical miles):

Regulations 22, 23, 25 and 27²⁰ of the Offshore Marine Conservation (Natural Habitats &c.) Regulations 2007 (as amended) outline the responsibilities of Competent Authorities to ensure compliance with the Habitats Directive. Regulation 22 requires Competent Authorities to consider appropriate conservation measures for Annex I habitats and Annex II species present within the SAC. Regulation 23 requires Competent Authorities to take appropriate steps to avoid the deterioration or disturbance of interest features for which the Offshore SAC is designated. Regulation 25 requires Competent Authorities to consider if a plan or

¹⁸ http://www.naturalengland.org.uk/Images/IDRB-sad_tcm6-21638.pdf

http://www.legislation.gov.uk/uksi/2010/490/regulation/36/made

project could be likely to have a significant effect on a European Offshore Marine Site and, if necessary, undertake an appropriate assessment for the plan or project. Regulation 27 requires Competent Authorities to review existing consents, permissions or authorisations and if necessary, affirm, modify or revoke them, undertaking an appropriate assessment where necessary. Competent Authorities must, within their areas of competence, have regard to both direct and indirect effects on interest features of the site. This may include consideration of issues outside the boundary of the SAC.

2.2.3 Activity outside the control of Relevant/Competent Authorities

Nothing within Regulation 35/18 advice will require Relevant Authorities to undertake any actions or ameliorate changes in the condition of interest features if it is shown that the changes result wholly from natural causes. Having issued Regulation 35/18 advice for this site, Natural England and JNCC will work with Relevant and Competent Authorities and others to agree, within a defined time frame, a protocol for evaluating observed changes in the site's condition and to develop an understanding of natural change and provide further guidance as appropriate and possible. This does not, however, preclude Relevant and Competent Authorities from taking any appropriate action to prevent deterioration to the interest features, and indeed such actions should be undertaken when required.

2.3 The role of conservation objectives

Conservation objectives are the starting point from which management schemes and monitoring programmes may be developed as they provide the basis for determining what may currently, or in the future, result in damage or deterioration to the features of the site and therefore prevent the feature(s) of the site from achieving/maintaining 'Favourable Condition'.

The UK conservation agencies use the term 'Favourable Condition' to represent the concept of 'Favourable Conservation Status' for the interest features of an individual SAC (Davies *et al.*, 2001). For an Annex I habitat, 'Favourable Conservation Status' under the Habitats Directive occurs when: i) its natural range and area it covers within that range are stable or increasing; and ii) the specific structure and functions, which are necessary for its long-term maintenance, exist and are likely to continue to exist for the foreseeable future; and iii) the conservation status of its typical species is favourable²¹ (Article 1e).

2.4 The role of advice on operations

The advice on operations set out in Section 4 of this document provides the basis for discussion about the nature and extent of the operations taking place within or close to the site and which may have an impact on its interest features. This advice should also be used to help identify the extent to which existing activities are, or can be made, consistent with the conservation objectives, and thereby focus the attention of Relevant and Competent Authorities and surveillance to areas that may need management measures.

This advice on operations may need to be supplemented through further discussions with the Relevant and Competent Authorities and any advisory groups formed for the site.

_

²¹ The term Favourable Conservation Status relates to the individual habitats and species over their natural range within the European Union. However, because the selection of the European network of SACs is seen as fundamental to achieving Favourable Conservation Status, the European Commission considers that the concept should also be applied at the site level.

2.5 Precautionary principle

All forms of environmental risk should be tested against the precautionary principle which means that where there are real risks to the site, lack of full scientific certainty should not be used as a reason for postponing measures that are likely to be cost effective in preventing such damage. It does not however imply that the suggested cause of such damage must be eradicated unless proved to be harmless and it cannot be used as a licence to invent hypothetical consequences. Moreover, it is important, when considering whether the information available is sufficient, to take account of the associated balance of likely costs, including environmental costs, and benefits (DETR & the Welsh Office, 1998).

3. Conservation objectives

3.1 Background to conservation objectives

The conservation objectives and definitions of favourable condition for features on the site may inform the scope and nature of any 'appropriate assessment' under the Habitats Regulations^{22,23}. An appropriate assessment will also require consideration of issues specific to the individual plan or project.

The scope and content of an appropriate assessment will depend upon the location, size and significance of the proposed project. Natural England and JNCC will advise on a case by case basis.

Following an appropriate assessment, Competent Authorities are required to ascertain the effect on the integrity of the site. The integrity of the site is defined in paragraph 20 of ODPM Circular 06/2005 (DEFRA Circular 01/2005)²⁴ as the coherence of its ecological structure and function, across its whole area, that enables it to sustain the habitat, complex of habitats and/or the levels of populations of the species for which it was classified. The determination of favourable condition is separate from the judgement of effect upon integrity. For example, there may be a time-lag between a plan or project being initiated and a consequent adverse effect upon integrity becoming manifest in the condition assessment. In such cases, a plan or project may have an adverse effect upon integrity even though the site remains in favourable condition, at least in the short term.

The conservation objectives for this site are provided in accordance with paragraph 17 of ODPM Circular 06/2005 (DEFRA Circular 01/2005) which outlines the appropriate assessment process. The entry on the Register of European Sites gives the reasons for which a site was classified or designated.

3.2 The Inner Dowsing, Race Bank and North Ridge cSAC conservation objectives

The formal conservation objectives for the Inner Dowsing, Race Bank and North Ridge cSAC interest features are provided 3.2.4 and 3.2.6. These are high-level objectives for the site's features; Natural England and JNCC may refine them in future as our understanding of the features improves and further information becomes available, such as survey work. They should be read in the context of other information, particularly:

²² The Conservation of Habitats and Species Regulations 2010: Regulation 61 and 63 by a competent authority and Regulation 21 by Natural England.

Offshore Marine Conservation (Natural Habitats &c.) Regulations 2007 (as amended): Regulation 25 and 27 by a competent authority.

http://www.communities.gov.uk/documents/planningandbuilding/pdf/147570.pdf

- the Selection Assessment Document²⁵ (for Inner Dowsing, Race Bank and North Ridge) which provides more detailed information about the site and evaluates its interest features according to the Habitats Directive selection criteria and guiding principles;
- the favourable condition table (Appendix A) providing information on how to recognise favourable condition for each of the features and which will act as a basis from which the monitoring programme will be developed; and
- the attached map (Appendix B) which show the known locations of the interest features.

3.2.1 Site features

The following Annex I habitats and features are present in the site:

- Sandbanks which are slightly covered by seawater at all time; consisting of the subfeatures:
 - Low diversity dynamic sand communities
 - o Moderate diversity gravelly muddy sand communities
- Reef (Sabellaria spinulosa reefs)

3.2.2 Sandbanks which are slightly covered by seawater all the time Definition

Sandbanks are elevated, elongated, rounded or irregular topographic features, permanently submerged and predominantly surrounded by deeper water. They consist mainly of sandy sediments, but larger grain sizes, including boulders and cobbles, or smaller grain sizes including mud may also be present on a sandbank. Banks where sandy sediments occur in a layer over hard substrata are classed as sandbanks if the associated biota are dependent on the sand rather than on the underlying hard substrata. "Slightly covered by sea water all the time" means that above a sandbank the water depth is seldom more than 20 m below chart datum. Sandbanks can, however, extend beneath 20 m below chart datum. It can, therefore, be appropriate to include in designations such areas where they are part of the feature and host its biological assemblages. Guidance by Klein (2006) was followed for identification of the geographical extent of the sandbank features.

3.2.3 Key sandbank sub-features of Inner Dowsing, Race Bank and North Ridge cSAC

The sandbank habitat of Inner Dowsing, Race Bank and North Ridge cSAC can be divided into subfeatures (Entec 2008b) as follows:

Dynamic sand communities

Much of the the benthic community on the crest area of sandbanks found within the Inner Dowsing, Race Bank & North Ridge cSAC is typical of a stressed, mobile sediment area. Communities are characterised by being largely impoverished, with low species abundance and diversity. They tend to be characterised by a few polychaete species (*Nepthys* sp., *Spio* sp., *Glycera* sp., *Eteone* sp. and *Phloe* sp.) and nemertean worms. Representative

²⁵ http://www.naturalengland.org.uk/Images/IDRB-sad_tcm6-21638.pdf

communities equate to a number of biotopes including SS.SSa.IFiSa.NcirBat and SS.SSa.IFiSa.IMoSa. (Entec, 2008b).

Gravelly muddy sand communities

Examples of this community can be found in the troughs between sand banks. In more gravelly areas a diverse attached epifauna is present, including bryozoans (for example Flustra foliacea, Conopeum reticulum and Electra pilosa), sponges, hydroids (Hydrallmania falcata, Tubularia indivisa) and tube building worms (Pomatoceros sp.). The tube building amphipod Ampelisca diadema is also abundant in some areas. Mobile epifauna include a variety of brittlestars and small crabs as well as pink shrimp (Pandalus montagui) and lobster (Homarus gammarus). In a number of places mussel (Mytilus edulis) density is reasonably high (Entec, 2008b).

3.2.4 The formal conservation objectives for Annex 1 Sandbanks slightly covered by seawater all the time

Subject to natural change²⁶, maintain²⁷ or restore²⁸ the sandbanks in favourable condition²⁹, in particular the sub-features:

- Gravelly muddy sand communities
- Dynamic sand communities

Evidence collated from MB106, Crown Estate, DECC and Limpenny *et al*, 2010, indicates that there are moderate levels of exposure to pressures associated with aggregate dredging and oil and gas, and windfarm infrastructure, and low levels of demersal fishing, to which the sandbank features are sensitive. As such these features may not be in favourable condition, and may require restoration, and therefore Inner Dowsing, Race Bank and North Ridge cSAC Annex I sandbanks currently have a conservation objective of 'maintain' or 'restore'. The conservation objective (and consequent advice) for the site may be revised at a later date should new information become available.

due to natural processes.

²⁶**Natural change** refers to changes in the habitat which are not a result of human influences. Human influence on the interest features is acceptable provided that it is proved to be/can be established to be compatible with the achievement of the conditions set out under the definition of favourable condition for each interest feature. A failure to meet these conditions, which is entirely a result of natural process will not constitute unfavourable condition, but may trigger a review of the definition of favourable condition. Features should not necessarily be considered in unfavourable condition when caused by the short term disappearance of a particular community

Maintain implies that based on our existing understanding the feature is regarded as being in favourable condition and will, subject to natural change, remain at its condition at designation. Understanding the functioning of large, varied, dynamic marine sites, which experience a variety of pressures resulting from historic and current activities, is difficult and consequently it is hard to define favourable condition precisely in such sites. The Selection Assessment Document indicates that human activity within this site is likely to have had an effect on the physical structure of the sandbanks, and on the biological communities which they support. Our assessment of the condition of the sandbank feature in relation to other activities occurring at the site may

also be revised in future.

Restore implies that the feature is degraded to some degree and that activities will have to be managed to reduce or eliminate negative impact(s). Restoration in the marine environment generally refers to natural recovery through the removal of unsustainable physical, chemical and biological pressures, rather than intervention (as is possible with terrestrial features).

²⁹ **Favourable condition** relates to the maintenance of the structure, function, and typical species for that feature within the site.

3.2.5 Reef (Sabellaria spinulosa reefs)

Definition

Reefs can be either biogenic concretions (i.e. a structure created by the animals themselves, such as mussels) or of geogenic origin (i.e. where animal or plant communities grow on raised or protruding rock). Only a few invertebrate species are able to develop biogenic reefs. The most important biogenic reef forming species in inshore British waters are Sabellaria alveolata, Sabellaria spinulosa, Mytilus edulis, Modiolus modiolus and Serpula vermicularis (Holt et al., 1998). Of these species, current evidence shows only Sabellaria spinulosa reefs present in the Inner Dowsing, Race Bank and North Ridge cSAC. Biogenic reefs can have a number of important effects on the physical environment: they often stabilise sands, gravels and stones; the shells or tubes of the organisms themselves provide hard substrata for attachment of sessile organisms; they may provide a diversity of crevices, surfaces and sediments for colonisation; and accumulated faeces, pseudofaeces and other sediments may be an important source of food for other organisms (Holt et al., 1998; Hendrick et al., 2011; Limpenny et al., 2010). For these reasons many biogenic reefs have a very rich associated fauna and flora, which at least in terms of macrofauna is often much richer and more diverse than in surrounding areas (Holt et al., 1998; Hendrick et al., 2011; Pearce et al., 2007). Guidance by Gubbay (2007) was followed for identification of Sabellaria spinulosa reef features.

3.2.6 The formal conservation objectives for Annex 1 Sabellaria spinulosa reefs

Subject to natural change, maintain or restore the reefs in favourable condition.

Evidence collated from MB106, Crown Estate, DECC and Limpenny *et al*, 2010, indicates that there are moderate levels of exposure to pressures associated with aggregate dredging and oil and gas, and windfarm infrastructure, and low levels of demersal fishing. Due to the high sensitivity of *Sabellaria* reef to those pressures these features may not be in favourable condition, and may require restoration.

The features' vulnerabilities to human pressures are further documented in section 5. However there is a lack of detailed information on the condition of the features, the levels of exposure to human activities and their impact on the features at this site. It is not presently possible to ascertain the degree to which the features have been damaged, and the extent to which restoration might be required, and therefore Inner Dowsing, Race Bank and North Ridge cSAC Annex I sandbanks currently have a conservation objective of 'maintain' or 'restore'. As outlined in section 3.3 below, further information will be required to assess and monitor favourable condition of the features at this offshore SAC. The conservation objective (and consequent advice) for the site may be revised at a later date should new information become available.

Favourable condition of the sandbanks and reefs will be determined through assessment that the following are maintained, or restored where deterioration has occurred, in the long term in the site:

- 1. Extent of the habitat (and elevation and patchiness for reef)
- 2. Diversity of the habitat
- 3. Community structure associated with the habitat (e.g. population structure of individual notable species and their contribution to the functioning of the habitat)
- 4. Natural environmental quality (e.g. water quality, suspended sediment levels, etc.)

The favourable condition table (Appendix A) further defines favourable condition for the interest features/sub-features of the site.

Further survey work will be undertaken of this site. This may result in the revision/addition of features to the site.

3.3 Background to favourable condition tables

The favourable condition table (Appendix A) further defines favourable condition for the interest features and sub–feature of the site.

On many terrestrial European sites, we have sufficient knowledge about the required condition of qualifying habitats to be able to define favourable condition with confidence. In contrast, understanding the functioning of large, varied, dynamic marine sites, which experience a variety of pressures resulting from historic and current activities, is much more difficult, and consequently it is much harder to define favourable condition so precisely in such sites. Activities that gradually damage a site can take time to show their effects. If evidence later shows an activity to be negatively affecting the conservation objectives of the site, then the site will be reassessed in light of this new information and restorative action put in place if needed.

Where there are more than one year's observations on the condition of marine habitats, all available information will need to be analysed to determine, where possible, any natural environmental trends at the site. This will provide the basis for judgements of favourable condition to be determined in the context of natural change. Where it becomes clear that certain attributes may indicate a cause for concern, and if further investigation indicates this is justified, we would advise that Relevant and/or Competent Authorities consider management action to restore the feature to favourable condition. Future advice may revise the assumptions about feature condition in light of monitoring results. This will be linked with any developments in our understanding of the structure and functioning of features and the pressures to which they are exposed.

The aim is to begin with a single agreed set of attributes that will be used as a basis for monitoring in order to report on the condition of features. Information from long-term monitoring work may result in modifications to these attributes and their associated measures and targets. Condition monitoring of the attributes may be of fairly coarse methodology, underpinned by more rigorous methods on specific areas within the site. Common Standards Monitoring (JNCC 2004) requires mandatory monitoring of some attributes of a designated feature, while other attributes are considered discretionary (or site-specific) and are incorporated to highlight local distinctiveness. Priority will be given to measuring attributes that are at risk from anthropogenic pressure and for which changes in management may be necessary. This information may be collected by Natural England or JNCC, or by other organisations through agreements.

The favourable condition table is the key source of information on the condition of site features. Other sources of information can also indicate the integrity and condition of the site. For example, variations within activity data may give an indication of the levels of pressure that may impact on the site features from which site condition may be inferred.

The condition monitoring programme will be developed through discussion with the Relevant and Competent Authorities and other interested parties, ideally as part of a management scheme. Natural England and JNCC will be responsible for collating the information required to assess condition, and will form a judgement on the condition of each feature within the site. The condition assessment will take into account all available information,

including other data on site integrity/condition that has been gathered by others for purposes such as appropriate assessment, licence applications etc. using the favourable condition table to guide the process.

4. Advice on operations

4.1 Background

In compiling this advice on operations Natural England and JNCC have considered the pressures that may be caused by activities, and the vulnerability of the site's interest features to those pressures. The following sections provide information to help relate general advice to each of specific interest features for the Inner Dowsing, Race Bank and North Ridge cSAC to current levels of human usage. This is aimed at being a broad assessment of operations and the vulnerability of features.

Scores of relative vulnerability and their derivation are provided in Appendix C. A summary of the operations which may cause deterioration or disturbance is given in Appendix D, and is detailed in Appendix E. Further explanation of the sensitivity of the interest features or sub-features follows with examples of their exposure and therefore their vulnerability to damage or disturbance from the listed categories of operations. This enables links to be made between the categories of operation and the ecological requirements of the features.

4.2 Purpose of advice

The purpose of this advice is to enable all Relevant Authorities to direct and prioritise their management of activities that pose a potential threat to the favourable condition of interest features of the Inner Dowsing, Race Bank and North Ridge cSAC.

The advice given here will inform, but is given without prejudice to, any advice provided under Regulation 61 or Regulation 63 (of the Habitats Regulations), and Regulation 25 or Regulation 27 (of the Offshore Marine Conservation (Natural Habitats &c.) on operations that qualify as plans or projects within the meaning of Article 6 of the Habitats Directive.

4.3 Methods for assessment

Six broad Pressure Categories which may cause deterioration of the natural habitats within the site (either alone or in combination), are considered in this document:

- Physical Loss
- Physical Damage
- Non-physical disturbance
- Toxic contamination
- Non-toxic contamination
- Biological disturbance

Example sources of pressures are provided (see Appendices D and E), although these examples are not inclusive of all potentially detrimental activities.

To develop this advice on operations Natural England and JNCC has used a three step process involving:

 an assessment of the sensitivity of the interest features or their component subfeatures to operations;

- an assessment of the exposure of each interest feature or their component subfeatures to operations; and
- a final assessment of current vulnerability of interest features or their component sub-features to operations.

This consistent three-step process enables Natural England and JNCC to both explain the reasoning behind our advice and identify to Relevant and Competent Authorities those operations which pose the greatest current threats to the favourable condition of the interest features on the site.

The best-available site-specific data on biotopes and species associated with the Annex I features or sub-features (Appendix G) were used for this assessment.

All the scores of relative sensitivity, exposure and vulnerability are derived using best available scientific information and informed scientific interpretation and judgement. The process uses sufficiently coarse categorisation to minimise uncertainty in information, reflecting the current state of our knowledge and understanding of the marine environment.

This approach therefore:

- enables links to be made between human activities and the ecological requirements of the habitats or species, as required under Article 6 of the Habitats Directive;
- provides a consistent framework to enable Relevant Authorities in England to assess the effects of activities and identify priorities for management within their areas of responsibility; and
- is appropriately robust to take into account the development of novel activities or operations which may cause deterioration or disturbance to the interest features of the site and should have sufficient stability to need only infrequent review and updating by Natural England and JNCC.

These broad categories provide a clear framework against which Relevant Authorities can assess activities under their responsibility.

Features not vulnerable to a pressure either because they are not sensitive or not exposed to that pressure, are not considered further in this advice.

4.3.1 Sensitivity assessment

The sensitivity assessment used is an assessment of the relative sensitivity of the interest features or the component sub-features, i.e. sandbanks and biogenic reef, to the broad categories of human activities.

In relation to this assessment, sensitivity has been defined as the intolerance of a habitat, community or individual (or individual colony) of a species to damage, or death, from an external factor (Hiscock, 1996). Sensitivity is dependent on the intolerance of a species or habitat to damage from an external factor and the time taken for its subsequent recovery. For example, a very sensitive species or habitat is one that may be killed or destroyed, and/or takes a very long time to recover.

The sensitivity of the sub-features was based on the sensitivities of their component biotopes (Appendix G), where sensitivity assessments were available. Biotope sensitivities for sandbanks were derived from the Marine Life Information Network (MarLIN) biology and sensitivity database (Tyler-Walters & Hiscock, 2003). Biotope sensitivities were assessed using the MarLIN approach (Hiscock & Tyler-Walters, 2006; Tyler-Walters & Hiscock, 2005; Tyler-Walters *et al.*, 2001, and are available from the MarLIN website³⁰.

Our assessment of the sensitivity of *Sabellaria spinulosa* reef is based on Tillin *et al.*, 2010; Hendrick, Foster-Smith & Davies, 2011; and Last *et al.*, 2011. The MarLIN website assesses the sensitivity of *Sabellaria spinulosa* individuals, and biotopes, but not specifically the reef feature itself.

4.3.2 Exposure assessment

This has been undertaken for the Inner Dowsing, Race Bank and North Ridge cSAC by assessing the relative exposure of the interest features or their component sub-features on the site to the effects of broad categories of human activities currently occurring on the site. These assessments were made on the basis of the best available information and advice. Appendix E contains the relative exposure of the Inner Dowsing, Race Bank and North Ridge cSAC sub-features to physical, chemical and biological pressures, with further detailed information provided within section 5 below.

As offshore sites cover a relatively large geographical area and precise information on operations within SAC boundaries is not available, assumptions needed to be made about the spatial extent, frequency and intensity of the pressures associated with some offshore activities. Expert judgement was used to determine which activities on or near the site are likely to affect interest features physically, chemically or biologically. Spatial data on offshore industry activities has been provided by The Crown Estate for aggregate extraction and windfarm development and UK Deal for oil and gas industry activities. UK-wide fisheries data for offshore waters are not yet available to Natural England and JNCC at sufficient resolution to enable a precise assessment of exposure to different types of fishing activities.

Fishing exposure data was also derived from work on a Defra marine biodiversity research programme (MB106)³¹. Estimations of fishing activity were derived from Vessel Monitoring System (VMS) data and are available for 2006-9. The data shows activity from all vessels (both UK and non-UK registered vessels) of at least 15m in length. MMO VMS data for UK vessels were linked to skipper logbook information in order to determine the fishing gear being employed (data anonymised before use). For non-UK registered vessels where logbook information is not available, information on fishing gear employed has been obtained from 'primary gear' listed on the EU vessel register. Unprocessed VMS data have been filtered using a simple speed rule of between 1 and 6 knots to indicate fishing activity for all gear types. Date and time information attached to unprocessed VMS data were used to determine elapsed time between consecutive VMS locations for each vessel (usually 2 hours) and summarised at a resolution of 0.05 decimal degrees. The same programme assessed distribution of potting activity, though this may not take account of potting from vessels less than 15m in length.

From landings data (for UK- and non-UK vessels landing to UK ports), provided by the Marine Management Organisation (MMO) information is also available on which target

³⁰ www.marlin.ac.uk

Cefas (2010) Report no. 1: Objective 1 – Provision of geo-database containing standardised layers showing the distribution of specified activities, sites and resources with associated metadata and comments. Project MB106: Further development of marine pressure data layers and ensuring the socio-economic data and data layers are developed for use in the planning of marine protected area networks.

species are removed from the ICES rectangle within which the site is based using particular gear types and the size of the vessel used. In some instances this may prove useful in indicating whether or not the feature is exposed to biological disturbance through extraction of species. However, this information obviously cannot take account of non-target species which may be caught. Additional research is needed to assess the distribution of static/set demersal gear use and the intensity of its physical and biological impacts. Vulnerability to these gears has been broadly assessed but is possibly an underestimate with low confidence.

The exposure assessment is based on best available information on the levels of pressures associated with activities at the Inner Dowsing, Race Bank and North Ridge site. While it is accepted that different gear types exert differing levels and types of pressures on the marine environment, it has not been possible to give consideration to this within the current assessment because there is insufficient information currently available to do so. For the purposes of this broad assessment of exposure to pressures associated with fishing activities, it has been assumed that all demersal gears interact with the feature in a similar way, exerting similar levels of pressures. JNCC and Natural England therefore have necessarily lower confidence in the assessment of interest feature exposure and vulnerability to pressures associated with demersal fishing activities.

If new information becomes available this may lead to modification of this advice.

Activities not currently occurring on the site may be proposed in the future; Competent Authorities will need to take into account both the sensitivity of the feature and the conservation objectives outlined in sections 3.2.4 and 3.2.6 whenever assessing the potential effects of new activities.

4.3.3 Vulnerability assessment

The third step in the process is to determine the vulnerability of interest features or their component sub-features to operations. This is an integration of sensitivity and exposure. Only if a feature is both sensitive and exposed to a human activity will it be considered vulnerable. In this context therefore, 'vulnerability' has been defined as the exposure of a habitat, community or individual (or individual colony) of a species to an external factor to which it is sensitive (Hiscock, 1996).

4.4 Update and review of advice

The most current information on operations which may cause deterioration of natural habitats for which the site has been designated is provided. Natural England and JNCC expect that the information on operational activities and patterns of usage will be refined as part of the process of developing any management scheme and through discussion with the Relevant and Competent Authorities. As part of this process the option of identifying a number of spatial zones with different activity levels may be appropriate. It is important that future consideration of this advice by Relevant Authorities and others takes account of changes in the usage patterns that have occurred at the site, over the intervening period, since the information was gathered. In contrast, the information provided in this advice on the sensitivity of interest features or sub-features is relatively stable and will only change as a result of an improvement in our scientific knowledge, which will be a relatively long term process. Advice for sites will be kept under review and will be periodically updated through discussions with Relevant and Competent Authorities and others to reflect significant changes in our understanding of sensitivity together with the potential effects of plans and projects on the marine environment.

5. Specific advice on operations for the Inner Dowsing, Race Bank and North Ridge cSAC

The following sections provide information to help relate general advice on those activities likely to result in damage or deterioration of features to each of the specific interest features of the Inner Dowsing, Race Bank and North Ridge cSAC.

This advice relates to the vulnerability of the interest features and sub-features of the Inner Dowsing, Race Bank and North Ridge cSAC as summarised in Appendix D and detailed in Appendix E. Further explanation of the sensitivity of the interest features or sub-features follows with examples of their exposure and therefore their vulnerability to damage or disturbance from the listed categories of operations. This enables links to be made between the categories of operation and the ecological requirements of the features.

Appendix E shows the sensitivity assessments for the features and sub-features of the Inner Dowsing, Race Bank and North Ridge cSAC. They are drawn from the MarLIN (MarLIN, 2006) for sandbanks and from MCZ sensitivity advice for FOCI (Features of Conservation Importance) for *Sabellaria spinulosa* reef. The evaluations presented are directly associated with sensitivities of biotopes known to be present within the SAC. The evaluations do not cover biotopes that are potentially present (Entec, 2008b).

5.1 Sandbanks which are slightly covered by seawater all the time Sub-feature 1 - Dynamic sand communities

There is no direct assessment of 'dynamic sand communities' on the MarLIN website (the widely used reference database for information on habitat ecology, distribution, species composition and likely sensitivity to human activities and natural events). Site-specific biotopes associated with dynamic sand communities³² were used to assess this sub-feature. Assessment relied on the availability of a MarLIN sensitivity assessment and, in line with the precautionary principle, when more than one biotope was present in a sub-feature, the highest MarLin sensitivity value present was used to represent this sub-feature.

Sub-feature 2 - Gravelly muddy sand communities

There is no direct assessment of the sandbanks which are slightly covered by seawater all the time sub-feature 'Gravelly muddy sand communities' on MarLIN website. Site-specific biotopes associated with Gravelly muddy sand communities³³ were used to assess this sub-feature. Assessment relied on the availability of a MarLIN sensitivity assessment and, in line with the precautionary principle, when more than one biotope was present in a sub-feature, the highest MarLin sensitivity value present was used to represent this sub-feature.

The applicability of the MarLIN assessments of sensitivity is dependent on the quality of available scientific information on these biotopes and their characterising species. In addition, both the biotope classification system and the MarLIN sensitivity assessments primarily rely on inshore biological data, so although they are applicable to habitats in offshore waters, confidence in these assessments in an offshore context is necessarily lower.

Sensitivity, exposure and vulnerability assessment of Interest features to physical, chemical and biological pressures:

-

³² According to best available information at the time of writing.

³³ According to best available information at the time of writing.

5.1.1 Physical loss

Sensitivity

The interest features are sensitive to physical loss through removal at moderate levels; and obstruction at high levels; and smothering at low levels.

Dynamic sand communities and gravelly muddy sand communities are relatively high energy habitats, often with a good ability to recover from physical disturbance, however, loss of distinct assemblages within the habitat sub-features through removal of sediment habitat may result in a decrease in the overall diversity of the interest feature. Lowering of the seabed through aggregate dredging can cause hydrographic changes which has the potential to impact sandbank form and function. Thus both sandbank sub-features are considered to have a moderate sensitivity to physical loss by removal.

Any construction over the sandbank feature would lead to its (partial) obstruction and removal. The natural development (shift in location and shape of a sandbank) and recovery of the feature may be prevented by any permanent infrastructure itself particularly if the construction affects the local hydrographic regime.

The dynamic sand community is also sensitive to smothering at a low level, particularly the lower lying or encrusting typical species.

Exposure

The site features are exposed to physical loss through removal at moderate levels (aggregate dredging), obstruction at low levels due to the placement of infrastructure such as cables on the seabed (oil and gas industry and offshore renewables infrastructure) and smothering at low levels (aggregate dredging).

Licensed aggregate extraction occurs within the site boundary. The primary impact of aggregate extraction will result in the removal and lowering of seabed surface (along with associated infauna and epifauna) within the path of the dredgehead.

The placement of oil and gas and offshore windfarm cables on the seabed both removes habitat and obstructs some areas of the features.

Vulnerability

Overall the vulnerability of the dynamic sand communities and gravelly muddy sand communities to removal and obstruction is moderate and to smothering is low.

5.1.2 Physical damage

Sensitivity

The sandbank features are sensitive to physical damage through changes in suspended sediment, surface abrasion (<25mm) and shallow abrasion (>25mm) at low levels.

High suspended sediment loads would be unlikely to affect the communities in this area as they are evolved to exist in waters with a high sediment load.

Dynamic sand communities are characterised by frequent disturbance by tidal currents, and contain organisms which are adapted to recurrent erosion and accretion (for example, polychaetes and amphipods which are able to re-burrow rapidly following disturbance). Following significant disturbance, communities can re-establish relatively quickly from the planktonic larval pool or migration from areas nearby, particularly as communities are largely

composed of opportunistic species. Indications are that this re-establishment can occur within a few tidal cycles (Sherman & Coull 1980, Palmer 1988, Giere 1993).

Gravelly muddy sand communities are generally based on more stable sediments with higher levels of organic matter. Whilst exposed to tidal currents, the habitats tend to be more diverse and contain a wide range of infauna and epifauna. These communities are more sensitive to physical damage as it takes longer for sediments and 'climax' communities to re-establish.

Exposure

The site features are exposed to changes in suspended sediment, and surface and shallow abrasion (aggregate dredging, demersal trawling, benthic dredging for seed mussel and turbine and cable installation) at low levels.

Studies have shown that the production of sediment plumes from aggregate dredging can be negligible in context of background suspended sediment concentrations (Hitchcock & Drucker, 1996; Newell *et al.*, 1998; Newell *et al.*, 2002). This may be the case here as strong tidal currents and fine sediments occur to the south and east of the site (Offshore Wind Power Ltd, 2002, IECS, 1999).

Some sections of the site (particularly within the deeper areas around Inner Dowsing and The Well) are actively trawled (Centrica, 2007) which may cause physical disturbance or abrasion of the habitat features The inshore portion of the site is a key area for the dredging of mussel seed and trawling for shrimp (Eastern Sea Fisheries Joint Committee, 2008). Overall the exposure to fishing effort is thought to result in low levels of physical disturbance or abrasion, although locally the exposure may be high.

Vulnerability

Overall the vulnerability of dynamic sand communities and the gravelly muddy sand communities within the Inner Dowsing, Race Bank and North Ridge cSAC to physical damage through changes in suspended sediment and surface and shallow abrasion, is considered to be low.

5.1.3 Toxic contamination

Sensitivity

For many benthic communities, the sensitivity of exposure to different chemicals is unknown, or limited to a small number of toxicity studies on specific species. Based on available published information considered by the MarLIN sensitivity assessment, the sensitivity of dynamic sand communities to the introduction of synthetic and non-synthetic compounds has been classified as moderate. The gravelly muddy sand communities are sensitive to the introduction of synthetic compounds at moderate levels and to non-synthetic compounds at low levels.

Exposure

The site features are likely to be exposed to both synthetic and non-synthetic compounds at low levels (due to shipping).

The Well channel, the northern part of which passes through the middle of the site, is one of the main approach channels into the ports in the inner Wash. Vessel traffic from the east and south also passes through the channel to the south of Race Bank. This increases the risk of contamination by accidental spillages of fuel or cargo, and although vessel traffic through the site is not particularly heavy, exposure is considered to be low.

Vulnerability

Overall the vulnerability of dynamic sand communities and gravelly muddy sand communities within the Inner Dowsing, Race Bank and North Ridge cSAC to toxic contamination (where sufficient information is available) is considered to be low.

5.1.4 Non-toxic contamination

Sensitivity

In accordance with the MarLIN sensitivity assessment, the sandbank and its associated communities are assessed to be sensitive to non-toxic contamination through changes in nutrient loading, organic loading, thermal regime and salinity at moderate levels. The two sand communities are not considered sensitive to decreases in turbidity, but are sensitive to increases in turbidity at low levels.

Exposure

The sandbank features are not likely to be exposed to changes in nutrient loading, organic loading, thermal regime or salinity. The sandbank features are considered to be exposed to changes in turbidity at low levels (aggregate dredging, demersal trawling, benthic dredging and installation of offshore renewables infrastructure).

Land run-off and sewage from shipping and platforms could potentially lead to changes in water quality at sea and in turn impact on the resident biology. Although the western section of the this site is located close to the shore, there are no significant point sources of nutrient or organic input to the site, or any thermal or low salinity discharges.

The sandbanks are considered to be exposed to changes in turbidity due to cable laying, aggregate dredging, demersal trawling and benthic dredging activities in and around the site. As the duration of these activities is short, and confined to discrete areas of the site, the exposure is considered to be low.

Vulnerability

Overall the vulnerability of dynamic sand communities and gravelly muddy sand communities within the Inner Dowsing, Race Bank and North Ridge cSAC to non-toxic contamination through changes in turbidity is considered to be low.

5.1.5 Biological disturbance

Sensitivity

The sensitivity of these sandbank features to selective extraction of species (demersal fishing) is considered to be moderate.

Removal of fish and crustacean species can have significant impacts on the structure and functioning of some benthic communities over and above the physical effects of fishing methods, e.g. shrimp are important prey items, and are associated with these sandbanks.

Exposure

The site features are exposed to selective extraction of species at unknown levels (demersal fishing).

The majority of the fishing activity within the site is for seed mussel, lobster, crab and whelk. Seasonal fishing for various species such as thornback rays, sea trout, mullet, mackerel and bass, cod, herring and whiting takes place across the site. Landings information for this site

cannot be accurately assessed as such information is collated for all fisheries in the ICES rectangle in which the site is located.

Vulnerability

It is not possible to quantify the level of vulnerability of the dynamic sand communities and gravelly muddy sand communities within this site to selective extraction of species.

It has not been possible to determine the degree to which the site features are exposed, and therefore vulnerable, to noise (acoustic), introduction of radionuclides, introduction of microbial pathogens or Introduction of non-native species.

5.2 Sabellaria spinulosa reefs

There is no direct assessment of *Sabellaria spinulosa* reef on the MarLIN website. The closest biotope, *Sabellaria spinulosa* on stable circalittoral mixed sediment (SS.SBR.PoR.SspiMx), does not have a full sensitivity assessment, and covers regions of crust and loose lying layers of *Sabellaria spinulosa* as well as reef. Our assessment of the sensitivity of Sabellaria spinulosa reef is based on Tillin *et al.*, 2010; Hendrick, Foster-Smith & Davies, 2011; and Last *et al.*, 2011. Further detail on our approach to evaluating sensitivity can be provided on request.

5.2.1 Physical loss

Sensitivity

The interest features are sensitive to physical loss through removal and obstruction at high levels.

Sabellaria spinulosa reefs are considered to be highly sensitive to physical loss through removal. Sabellaria spinulosa reef provides an important hard substrate within a predominately soft-sediment environment, which provides unique refuge for certain species. Biogenic reefs increase habitat heterogeneity and offer associated species a surface for attachment (e.g. tubeworms, hydroids, bryozoans, sponges and ascidians), and a place to escape from predation (Bruno & Bertness, 2001). Any construction on the reef feature would lead to its (partial) removal.

The reef can be highly sensitive to obstruction. Any permanent infrastructure may prevent their natural recovery through obstruction.

As Sabellaria reefs are adapted to moderate sediment loads, they are not considered sensitive to smothering.

Exposure

The reef features are exposed to removal (aggregate dredging) and to obstruction at moderate levels (oil and gas industry and offshore renewables infrastructure), and to smothering at low levels (aggregate dredging). There are four windfarm projects on the site with their associated cabling, although only two are currently operational (Crown Estate, 2012). There are five aggregate areas. Although there are no oil or gas platforms within the site, 122 km of gas industry related pipelines run through the site.

The reef feature is considered to have higher exposure to obstruction than the sandbank feature as the affected proportion of this habitat is higher although the absolute amounts of habitat loss are small.

Vulnerability

Overall the vulnerability of Sabellaria spinulosa reef within this site to removal and obstruction is considered to be high.

5.2.2 Physical damage

Sensitivity

The feature is sensitive to physical damage through surface abrasion (<25mm) and shallow abrasion (>25mm) at high levels.

If the physical structure of the reef is damaged or destroyed the habitat will reduce in diversity. In general, whilst the reef is able to recover, this recovery may take some time, and is dependent on the prevailing environmental conditions (Pearce *et al.*, 2007; Limpenny *et al.*, 2010; Hendrick *et al.*, 2011).

Studies have shown that high suspended sediment loads would be unlikely to affect *Sabellaria spinulosa* reef as they are evolved to exist in, and are dependent on such waters to promote reef growth. Therefore, the reef is not considered to be sensitive to changes (increases) in suspended sediments loads. However a decrease in suspended sediment loads may affect the ability for reef generation/evolution and/or maintenance.

Exposure

The site features are exposed to changes in suspended sediment, and to surface abrasion (<25mm) and shallow abrasion (>25mm) at low levels (demersal trawling, benthic dredging for seed mussel and turbine and cable installation).

See exposure information provided under 'Physical Damage' for sandbanks above.

Vulnerability

Overall the vulnerability of Sabellaria spinulosa reef within this site to surface and shallow abrasion is considered to be moderate.

5.2.3 Non-Toxic contamination

Sensitivity

Sabellaria spinulosa is considered to be sensitive to non-toxic contamination through changes in salinity at low levels.

Sabellaria spinulosa is not sensitive to the other non-toxic contamination pressures (i.e. changes in nutrient loading, changes in organic loading, and changes in thermal regime) and therefore has no vulnerability to these pressures.

Exposure

The reef is exposed to changes in turbidity at low levels (demersal trawling). There is no likelihood of human activities in the area changing the salinity over the reef feature.

See exposure information provided under 'non-toxic contamination' for sandbanks above.

Vulnerability

It is not considered that *Sabellaria spinulosa* reef within this site is vulnerable to non-toxic contamination.

5.2.4 Biological disturbance

Sensitivity

The sensitivity of the Sabellaria reef feature to selective extraction of species (demersal fishing) is considered to be moderate.

See section 5.1.5 for more information.

Exposure

The site features are exposed to selective extraction of species at unknown levels (demersal fishing).

See exposure information under "Physical Damage" for sandbanks above.

Vulnerability

It is not possible to quantify the level of vulnerability of the Sabellaria spinulosa reef within this site to selective extraction of species.

The reef feature is not sensitive, and therefore cannot be vulnerable, to smothering, noise, visual presence, the introduction of synthetic and non-synthetic compounds, radionuclides, changes in nutrient loading, organic loading, thermal regime or turbidity or the introduction of microbial pathogens or non-native species.

5.3 Risk assessment

Natural England and JNCC have assessed the risk of damage to the features of the site from activities which may result in pressures to which a feature is highly or moderately vulnerable. This assessment takes account of the current management of that activity. This assessment highlights those activities that pose moderate or high risks of damage to the feature and can assist Competent Authorities in ensuring that the features achieve favourable condition.

In our assessments, high-risk activities are those to which the feature is highly or moderately vulnerable, and for which there is insufficient management. For example, industries or activities which are not location specific and not subject to prior consent procedures or reliable enforcement are more likely to cause damage/disturbance to the interest feature. These industries include fishing. However, clearly not all activities associated with these industries are detrimental to interest features.

Low-risk activities will be those where there is no feature vulnerability (i.e. the activity does not interact with the feature) or where the moderate or high vulnerability is mitigated by management measures. For example, industries that are location specific are always subject to prior consent (often including explicit environmental impact assessment) and have clear reliable methods of enforcement; there is generally a lower likelihood of causing damage or disturbance to interest features.

Under Regulation 25 of the Offshore Regulations, before a Competent Authority undertakes or authorises a plan or project which may have a significant effect on the site, it is required to carry out an Appropriate Assessment to assess the implications for the site in view of its conservation objectives. The Competent Authority can only agree to the plan or project if it has ascertained that it will not adversely affect the integrity of the site but can agree to a plan or project for imperative reasons of overriding public interest (IROPI), notwithstanding its adverse effect, if there are no alternative solutions.

If consent has already been granted by a Competent Authority for a plan or project at the time a site becomes a European Offshore Marine Site, under the Offshore Regulations that consent will need to be reviewed against the conservation objectives for the site, and affirmed, modified or revoked. This includes the activities of the oil and gas, aggregates and renewable energy industry sectors.

Only high or medium risk activities are noted here, see Appendix F for the risk assessment.

Within the Inner Dowsing, Race Bank and North Ridge site, the following offshore activity is currently considered to pose a **high risk** to the interest features:

Demersal fishing

Competent Authorities are advised to assess, and if necessary consider management actions that might need to be taken to reduce the risk of damage associated with this activity to the SAC features.

6 References

CENTRICA, 2007. Lincs Offshore Windfarm Environmental Statement

CENTRICA, 2009. Race Bank Offshore Windfarm Environmental Statement: Volume 1 Offshore.

CROWN ESTATE. 2012. UK Licensed marine aggregate dredging areas (GIS data). http://www.thecrownestate.co.uk/marine/downloads/marine-aggregate-downloads/

CROWN ESTATE, 2012. UK Offshore Wind Report. Available from http://www.thecrownestate.co.uk

DEAL (2012) *UK Offshore Oil and Gas Sub-sea pipelines and infrastructure* [online] Deal: UK Offshore Oil and Gas Information. Available from: http://www.ukdeal.co.uk

DETR & THE WELSH OFFICE. 1998. European Marine Sites in England & Wales - A guide to the Conservation (Natural Habitats &c.) Regulations 1994 and to the Preparation and Application of Management Schemes. London: DETR.

EASTERN SEA FISHERIES JOINT COMMITTEE, 2008. Seed mussel and Sabellaria reef survey results, unpublished data.

ELLIOTT, M., NEWELL, S., JONES, N.V., READ, S.J., CUTTS, N.D. & HEMINGWAY, K.L.. 1998. Intertidal Sand and Mudflats & Subtidal Mobile Sandbanks (volume II). An overview of dynamic and sensitivity characteristics for conservation management of marine SACs. Scottish Association for Marine Science (UK Marine SACs Project). 151 Pages.

ENTEC UK LTD. 2008a. SAC selection assessment: Outer Wash Sandbanks. Report to Natural England as part of Contract FST20-18-030.

ENTEC UK LTD, 2008b. Outer Wash Marine dSACs: info for Reg 33 Advice. Report to Natural England as part of Contract FST20-18-030, January 2008.

GARDLINE ENVIRONMENTAL LTD, 2010. Bacton to Baird Pipeline Route and Environmental Survey, October and November 2009, Habitat Assessment Report. 1578-0709-BSCL. February 2010.

GIERE, O. 1993. Meiobenthology: the microscopic fauna in aquatic sediments. Berlin; Springer.

GUBBAY, S., 2007. Defining and managing *Sabellaria spinulosa* reefs: report of an interagency workshop 1-2 May, 2007. Joint Nature Conservation Committee Report No. 405. 22pp. JNCC, Peterborough. ISSN 0963-8091.

HENDRICK, V. J., FOSTER-SMITH, R. L., DAVIES, A. J., 2011. Biogenic Reefs and the Marine Aggregate Industry. Marine ALSF Science Monograph Series No. 3. MEPF 10/P149. (Edited by R. C. Newell & J. Measures). 60pp. ISBN: 978 0 907545 46 0.

HISCOCK, K. 1996. Marine Nature Conservation Review: rationale and methods. Peterborough, JNCC.

HITCHCOCK, D.R., & DRUCKER, B.R. 1996. Investigation of benthic and surface plumes associated with marine aggregates mining in the United Kingdom. In the Global Ocean -

towards operational oceanography. Proceedings of Conference on Oceanology International. Spearhead Publications, Surrey Conference Proceedings 2, 221-84.

HISCOCK, K., TYLER-WALTERS, H., 2006. Assessing the sensitivity of seabed species and biotopes - the Marine Life Information Network (MarLIN). Hydrobiologia, 555, 309-320.

HOLT, T.J., REES, E.I., HAWKINS, S.J. & SEED, R. 1998. Biogenic Reefs (volume IX). An overview of dynamic and sensitivity characteristics for conservation management of marine SACs. Scottish Association for Marine Science (UK Marine SACs Project).

JNCC, 2004. Common Standards Monitoring Guidance for Marine, Version August 2004, ISSN 1743-8160.

KLEIN, A., 2006. Identification of submarine banks in the North Sea and the Baltic Sea with the aid of TIN modelling. *In*: VON NORDHEIM, H., BOEDEKER, D. & KRAUSE, J.C. (Eds.). Progress in Marine Conservation in Europe. Natura 2000 Sites in German Offshore Waters. Springer, Berlin, Heidelberg, New York, pp. 97-110.

LAST KS, HENDRICK VJ, BEVERIDGE CM & DAVIES AJ. 2011. Measuring the effects of suspended particulate matter and smothering on the behaviour, growth and survival of key species found in areas associated with aggregate dredging. Report for the Marine Aggregate Levy Sustainability Fund, Project MEPF 08/P76. 69 pp.

LIMPENNY D.S, FOSTER-SMITH R L. EDWARDS T M, HENDRICK V J, DIESING M, EGGLETON J D, MEADOWS W J, CRUTCHFIELD Z, PFEIFER S, and REACH I S. 2010. Best methods for identifying and evaluating Sabellaria spinulosa and cobble reef. Aggregate Levy Sustainability Fund Project MAL0008. Joint Nature Conservation Committee, Peterborough, 134 pp. ISBN: 978-0-907545-33-0

MARLIN. 2006. Marine Life Information Network: Biology and Sensitivity Key Information Sub-programme [online] Plymouth: Marine Biological Association of the United Kingdom. Available from: http://www.marlin.ac.uk/

MARINE AGGREGATE LEVY SUSTAINABILTY FUND (MALSF), 2010. East Coast Regional Environmental Characterisation preliminary data. www.marinealsf.org.uk

NEWELL, R.C., SEIDERER, L.J. & HITHCOCK, D.R. 1998. The impact of dredging works in coastal waters: A review of the sensitivity to disturbance and subsequent recovery of biological resources on the sea bed. Oceanography and Marine Biology, 36: 127-178.

NEWELL, R.C., SEIDERER, L.J., SIMPSON, N.M. & ROBINSON, J.E. 2002. Impact of marine aggregate dredging and overboard screening on benthic biological resources in the central North Sea: Production license Area 408. Coal Pit. Marine Ecological Surveys Limited. Technical Report No. ER1/4/02 to the British Marine Aggregate Producers Association (BMAPA). 72pp.

PALMER, M. A. (1988). Dispersal of marine meiofauna: a review and conceptual model explaining passive transport and active emergence with implications for recruitment. Marine Ecology Progress Series. 48, 81-91.

PEARCE, B., TAYLOR, J. & SEIDERER, L.J. 2007. Recoverability of Sabellaria spinulosa following aggregate extraction. Aggregate Levy Sustainability Fund MAL0027. Marine

Ecological Surveys Limited, 24a Monmouth Place, Bath, BA1 2AY. 87pp. ISBN 978-0-9506920-1-2.

SEAZONE SOLUTIONS LTD., 2009a. Coastal Digital Elevation Mode.

SEAZONE SOLUTIONS LTD., 2009b. Digital Survey Bathymetry for the East Coast REC study area.

SHERMAN, K. M., & COULL, B.C. 1980. The response of meiofauna to sediment disturbance. Journal of Experimental Marine Biology and Ecology 46, 59-71

TILLIN, H.M., HULL, S.C., TYLER-WALTERS, H., 2010. Development of a sensitivity matrix (pressures-MCZ/MPA features). Report to the Department of the Environment, Food and Rural Affairs from ABPMer, Southampton and the Marine Life Information Network (MarLIN) Plymouth: Marine Biological Association of the UK. Defra contract number MB0102 Task 3A, Report No. 22.

TYLER-WALTERS, H. & HISCOCK, K., 2005. Impact of human activities on benthic biotopes and species. Report to Department for Environment, Food and Rural Affairs from the Marine Life Information Network (MarLIN). Plymouth: Marine Biological Association of the UK. [Contract no. CDEP 84/5/244]

WOO J, 2008. The "reefiness" of *Sabellaria spinulosa* in The Wash: a report on the results of the 2007 AGDS survey. Eastern Sea Fisheries Joint Committee, King's Lynn.

Appendix A

Favourable Condition Table (FCT) for the Inner Dowsing, Race Bank and North Ridge cSAC

Feature: Sandbanks which are slightly covered by seawater all the time

Attribute	Measure	Target	Comment
Extent of sandbanks	Overall area (ha) of sandbanks assessed at least once during the	No decrease in extent from established baseline, subject to	Consideration of changes in extent will need to take account of the
(Mandatory Common Standards	reporting cycle.	natural change.	dynamic nature of the sandbank.
Monitoring (CSM) attribute)			The map (appendix B) shows the
		Baseline partially established.	extent of the features at time of
		Informed by Entec (2008b), Entec	publication.
		(2008a), Seazone Solutions Ltd	
		(2009 a,b), MALSF (2010). Further	
		surveys undertaken in 2011 to	
		complete the baseline – analysis	
		ongoing.	

Attribute	Measure	Target	Comment
Topography of sandbanks (Mandatory CSM attribute)	Depth distribution of sandbanks from selected sites, measured periodically, with frequency to be determined.	No alteration in topography of the sandbanks, subject to natural change.	The depth and distribution of the sandbanks reflects the energy conditions and stability of the
(Manualory Colvi attribute)	with frequency to be determined.	Baseline partially established: Entec (2008b), Entec (2008a), Seazone Solutions Ltd (2009 a,b), MALSF (2010). Further surveys undertaken in 2011 to complete the baseline – analysis ongoing.	sediment, which is key to the structure of the feature. However, it should be noted that subtidal sandbanks are naturally dynamic environments and sections of them may be subject to significant fluctuations in height over time, while other sections are more stable
Sediment character (Mandatory CSM attribute)	Assessed using Particle Size Analysis (PSA).Parameters include percentage sand/silt/gravel, mean and median grain size, and sorting coefficient, used to characterise sediment type.	Maintain distribution of dynamic and stable sand and mixed sediments subject to natural change. Average PSA parameters should not deviate significantly from the baseline established for the sites, subject to natural change. Baseline partially established: (MALSF, 2010). Further surveys undertaken in 2011 to complete the baseline – analysis ongoing.	Sediment character is key to the structure of the sandbank, and reflects the physical processes acting on it. In addition to this, the sediment character is instrumental in determining the biological communities present on the sandbank.
Distribution of sub-features and biotopes (Distribution of biotopes is mandatory CSM attribute and Distribution of sub-features is discretionary CSM attribute)	Distribution and extent of community types, measured by grab sampling or drop down video. Frequency and occurrence of component species of representative sandbank biotopes, SS.SCS.CCS.PomB, SS.SCS.CCS.MedLumVen, SS.Ssa.IMuSa.EcorEns, SS.Ssa.IFISa.ScupHyd, SS.SSa.IFISa.IMoSa,	Maintain the distribution of subtidal sandbank communities, subject to natural change. Baseline partially established: Centrica (2009), Entec (2008a). Further surveys undertaken in 2011 to complete the baseline – analysis ongoing.	Notable biotopes should be selected owing to their national significance, sensitivity, or representativity as a typical biotope for the biological zone. Where a biotope is lost from a baseline known area of presence (outside expected natural variation), leading to a loss of the conservation interest of the site, then condition

Attribute	Measure	Target	Comment
	SS.SCS.ICS.Glap, SS.SCS.ICS.HeloMsim, SS.SSa.IFiSa.NcirBat and SS.SCS.ICS.SLan (Centrica, 2009; Entec, 2008a). measured once, during summer, within the reporting cycle. Distribution of sub-features Dynamic sand communities and Gravelly muddy sand communities has not yet been determined		should be considered unfavourable. Changes in the presence or distribution of biotopes may indicate long-term changes in the physical conditions at the site, and deterioration in the overall biological value of the site. Please refer to Appendix G for further details of the listed biotopes and where they are derived from.

Attribute	Measure	Target	Comment
Species composition of representative or notable biotopes (Discretionary CSM attribute)	Species composition of representative or notable biotopes is measured by grab sampling or drop down video.	No decline in biotope quality as a result of reduction in species richness or loss of species of ecological importance, subject to natural change. Baseline yet to be established: Centrica (2009), Entec (2008a). Further surveys undertaken in 2011 to complete the baseline – analysis ongoing.	Whilst some change in community composition over time is expected (for example, as part of cyclic changes or successional trends) changes in the overall nature of communities across the key representative biotopes sandbank, may indicate deterioration in the condition of the biodiversity of the sandbanks. Species composition is an important contributor to the structure of a biotope. The presence and abundance of a characterising species gives an indication of the quality of a biotope, and any change in composition may indicate a cyclic change or trend in the sandbank community. Where changes in species composition are known to be clearly attributable to natural succession, known cyclical change or mass recruitment or dieback of characterising species, then the target value should accommodate this variability. Where there is a change in biotope quality outside the expected variation or a loss of the conservation interest of the site, then condition should be
Species population measures (Discretionary CSM attribute)	Species are not yet specified	Maintain age/size class structure of individual species Baseline yet to be established	considered unfavourable. Changes in presence and/or abundance of a species can critically affect the physical and functional nature of the habitat,

leading to unfavourable condition. The species selected should serve an important role in the structure and function of the biological community. Whilst some change in community structure over time is expected (for example, as part of cyclic changes or successional trends) changes in the overall nature of communities across the sandbank, including mobile species e.g., fish, crustacean species etc., may indicate deterioration in the condition of the biodiversity of the sandbanks. Where the field assessment judges changes in the presence and/or abundance of specified species to be unfavourable, and subsequent investigation reveals the cause is clearly attributable to natural succession and known cyclical change (such as mass recruitment and dieback of characterising species), the final assessment will require expert judgement by Natural England advisers to determine the reported condition of the feature. The feature's condition could be declared favourable where the expert judgement of Natural England/JNCC advisers is certain that the conservation interest of the feature interest of the conservation interest of the feature is not compromised by the failure of this estribute to meet its	Attribute	Measure	Target	Comment
an important role in the structure and function of the biological community. Whilst some change in community structure over time is expected (for example, as part of cyclic changes or successional trends) changes in the overall nature of communities across the sandbank, including mobile species e.g., fish, crustacean species etc, may indicate deterioration in the condition of the biodiversity of the sandbanks. Where the field assessment judges changes in the presence and/or abundance of specified species to be unfavourable, and subsequent investigation reveals the cause is clearly attributable to natural succession and known cyclical change (such as mass recruitment and dieback of characterising species), the final assessment will require expert judgement by Natural England advisers to determine the reported condition of the feature. The feature's condition could be declared favourable where the expert judgement of Natural England/JNCC advisers is certain that the conservation interest of the				
community. Whilst some change in community structure over time is expected (for example, as part of cyclic changes or successional trends) changes in the overall nature of communities across the sandbank, including mobile species et, may indicate deterioration in the condition of the biodiversity of the sandbanks. Where the field assessment judges changes in the presence and/or abundance of specified species to be unfavourable, and subsequent investigation reveals the cause is clearly attributable to natural succession and known cyclical change (such as mass recruitment and dieback of characterising species), the final assessment will require expert judgement by Natural England advisers to determine the reported condition of the feature. The feature's condition could be declared favourable where the expert judgement of Natural England/JNCC advisers is certain that the conservation interest of the feature is not compromised by the				an important role in the structure
Whilst some change in community structure over time is expected (for example, as part of cyclic changes or successional trends) changes in the overall nature of communities across the sandbank, including mobile species e.g. fish, crustacean species etc, may indicate deterioration in the condition of the biodiversity of the sandbanks. Where the field assessment judges changes in the presence and/or abundance of specified species to be unfavourable, and subsequent investigation reveals the cause is clearly attributable to natural succession and known cyclical change (such as mass recruitment and dieback of characterising species), the final assessment will require expert judgement by Natural England advisers to determine the reported condition of the feature. The feature's condition could be declared favourable where the expert judgement of Natural England/JNCC advisers is certain that the conservation interest of the feature is not compromised by the				
structure over time is expected (for example, as part of cyclic changes or successional trends) changes in the overall nature of communities across the sandbank, including mobile species e.g. fish, crustacean species etc, may indicate deterioration in the condition of the biodiversity of the sandbanks. Where the field assessment judges changes in the presence and/or abundance of specified species to be unfavourable, and subsequent investigation reveals the cause is clearly attributable to natural succession and known cyclical change (such as mass recruitment and dieback of characterising species), the final assessment will require expert judgement by Natural England advisers to determine the reported condition of the feature. The feature's condition could be declared favourable where the expert judgement of Natural England/JNCC advisers is certain that the conservation interest of the feature is not compromised by the				community.
example, as part of cyclic changes or successional trends) changes in the overall nature of communities across the sandbank, including mobile species e.g. fish, crustacean species etc, may indicate deterioration in the condition of the biodiversity of the sandbanks. Where the field assessment judges changes in the presence and/or abundance of specified species to be unfavourable, and subsequent investigation reveals the cause is clearly attributable to natural succession and known cyclical change (such as mass recruitment and dieback of characterising species), the final assessment will require expert judgement by Natural England advisers to determine the reported condition of the feature. The feature's condition could be declared favourable where the expert judgement of Natural England/INCC advisers is certain that the conservation interest of the feature is not compromised by the				
or successional trends) changes in the overall nature of communities across the sandbank, including mobile species e.g. fish, crustacean species etc, may indicate deterioration in the condition of the biodiversity of the sandbanks. Where the field assessment judges changes in the presence and/or abundance of specified species to be unfavourable, and subsequent investigation reveals the cause is clearly attributable to natural succession and known cyclical change (such as mass recruitment and dieback of characterising species), the final assessment will require expert judgement by Natural England advisers to determine the reported condition of the feature. The feature's condition could be declared favourable where the expert judgement of Natural England/JNCC advisers is certain that the conservation interest of the feature is not compromised by the				
the overall nature of communities across the sandbank, including mobile species e.g. fish, crustacean species etc., may indicate deterioration in the condition of the biodiversity of the sandbanks. Where the field assessment judges changes in the presence and/or abundance of specified species to be unfavourable, and subsequent investigation reveals the cause is clearly attributable to natural succession and known cyclical change (such as mass recruitment and dieback of characterising species), the final assessment will require expert judgement by Natural England advisers to determine the reported condition of the feature. The feature's condition could be declared favourable where the expert judgement of Natural England/JNCC advisers is certain that the conservation interest of the feature is not compromised by the				
across the sandbank, including mobile species e.g. fish, crustacean species etc, may indicate deterioration in the condition of the biodiversity of the sandbanks. Where the field assessment judges changes in the presence and/or abundance of specified species to be unfavourable, and subsequent investigation reveals the cause is clearly attributable to natural succession and known cyclical change (such as mass recruitment and dieback of characterising species), the final assessment will require expert judgement by Natural England advisers to determine the reported condition of the feature. The feature's condition could be declared favourable where the expert judgement of Natural England/JNCC advisers is certain that the conservation interest of the feature is not compromised by the				
mobile species e.g. fish, crustacean species etc, may indicate deterioration in the condition of the biodiversity of the sandbanks. Where the field assessment judges changes in the presence and/or abundance of specified species to be unfavourable, and subsequent investigation reveals the cause is clearly attributable to natural succession and known cyclical change (such as mass recruitment and dieback of characterising species), the final assessment will require expert judgement by Natural England advisers to determine the reported condition of the feature. The feature's condition could be declared favourable where the expert judgement of Natural England/JNCC advisers is certain that the conservation interest of the feature is not compromised by the				
deterioration in the condition of the biodiversity of the sandbanks. Where the field assessment judges changes in the presence and/or abundance of specified species to be unfavourable, and subsequent investigation reveals the cause is clearly attributable to natural succession and known cyclical change (such as mass recruitment and dieback of characterising species), the final assessment will require expert judgement by Natural England advisers to determine the reported condition of the feature. The feature's condition could be declared favourable where the expert judgement of Natural England/NNCC advisers is certain that the conservation interest of the feature is not compromised by the				
biodiversity of the sandbanks. Where the field assessment judges changes in the presence and/or abundance of specified species to be unfavourable, and subsequent investigation reveals the cause is clearly attributable to natural succession and known cyclical change (such as mass recruitment and dieback of characterising species), the final assessment will require expert judgement by Natural England advisers to determine the reported condition of the feature. The feature's condition could be declared favourable where the expert judgement of Natural England/JNCC advisers is certain that the conservation interest of the feature is not compromised by the				
Where the field assessment judges changes in the presence and/or abundance of specified species to be unfavourable, and subsequent investigation reveals the cause is clearly attributable to natural succession and known cyclical change (such as mass recruitment and dieback of characterising species), the final assessment will require expert judgement by Natural England advisers to determine the reported condition of the feature. The feature's condition could be declared favourable where the expert judgement of Natural England/JNCC advisers is certain that the conservation interest of the feature is not compromised by the				
changes in the presence and/or abundance of specified species to be unfavourable, and subsequent investigation reveals the cause is clearly attributable to natural succession and known cyclical change (such as mass recruitment and dieback of characterising species), the final assessment will require expert judgement by Natural England advisers to determine the reported condition of the feature. The feature's condition could be declared favourable where the expert judgement of Natural England/JNCC advisers is certain that the conservation interest of the feature is not compromised by the				biodiversity of the sandbanks.
abundance of specified species to be unfavourable, and subsequent investigation reveals the cause is clearly attributable to natural succession and known cyclical change (such as mass recruitment and dieback of characterising species), the final assessment will require expert judgement by Natural England advisers to determine the reported condition of the feature. The feature's condition could be declared favourable where the expert judgement of Natural England/JNCC advisers is certain that the conservation interest of the feature is not compromised by the				Where the field assessment judges
be unfavourable, and subsequent investigation reveals the cause is clearly attributable to natural succession and known cyclical change (such as mass recruitment and dieback of characterising species), the final assessment will require expert judgement by Natural England advisers to determine the reported condition of the feature. The feature's condition could be declared favourable where the expert judgement of Natural England/JNCC advisers is certain that the conservation interest of the feature is not compromised by the				
investigation reveals the cause is clearly attributable to natural succession and known cyclical change (such as mass recruitment and dieback of characterising species), the final assessment will require expert judgement by Natural England advisers to determine the reported condition of the feature. The feature's condition could be declared favourable where the expert judgement of Natural England/JNCC advisers is certain that the conservation interest of the feature is not compromised by the				
clearly attributable to natural succession and known cyclical change (such as mass recruitment and dieback of characterising species), the final assessment will require expert judgement by Natural England advisers to determine the reported condition of the feature. The feature's condition could be declared favourable where the expert judgement of Natural England/JNCC advisers is certain that the conservation interest of the feature is not compromised by the				
succession and known cyclical change (such as mass recruitment and dieback of characterising species), the final assessment will require expert judgement by Natural England advisers to determine the reported condition of the feature. The feature's condition could be declared favourable where the expert judgement of Natural England/JNCC advisers is certain that the conservation interest of the feature is not compromised by the				
change (such as mass recruitment and dieback of characterising species), the final assessment will require expert judgement by Natural England advisers to determine the reported condition of the feature. The feature's condition could be declared favourable where the expert judgement of Natural England/JNCC advisers is certain that the conservation interest of the feature is not compromised by the				
species), the final assessment will require expert judgement by Natural England advisers to determine the reported condition of the feature. The feature's condition could be declared favourable where the expert judgement of Natural England/JNCC advisers is certain that the conservation interest of the feature is not compromised by the				
require expert judgement by Natural England advisers to determine the reported condition of the feature. The feature's condition could be declared favourable where the expert judgement of Natural England/JNCC advisers is certain that the conservation interest of the feature is not compromised by the				
England advisers to determine the reported condition of the feature. The feature's condition could be declared favourable where the expert judgement of Natural England/JNCC advisers is certain that the conservation interest of the feature is not compromised by the				
reported condition of the feature. The feature's condition could be declared favourable where the expert judgement of Natural England/JNCC advisers is certain that the conservation interest of the feature is not compromised by the				
The feature's condition could be declared favourable where the expert judgement of Natural England/JNCC advisers is certain that the conservation interest of the feature is not compromised by the				
declared favourable where the expert judgement of Natural England/JNCC advisers is certain that the conservation interest of the feature is not compromised by the				
England/JNCC advisers is certain that the conservation interest of the feature is not compromised by the				declared favourable where the
that the conservation interest of the feature is not compromised by the				
feature is not compromised by the				
				failure of this attribute to meet its

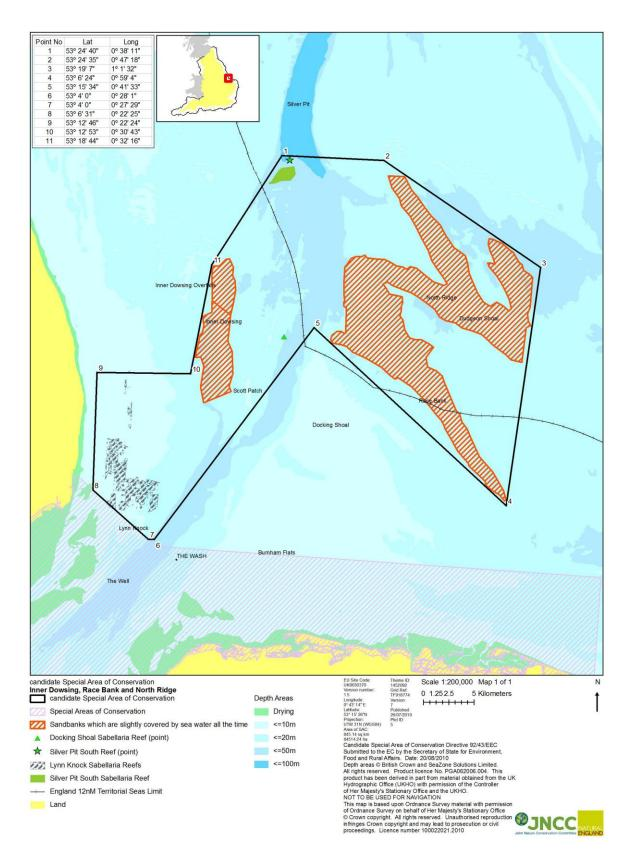
Attribute	Measure	Target	Comment
			target condition. Where there is a
			change outside the expected
			variation or a loss of the
			conservation interest of the site,
			(e.g. due to anthropogenic activities
			or unrecoverable natural losses)
			then condition should be
			considered unfavourable

Feature: *Sabellaria spinulosa* reef Sub-feature: General

Attribute	Measure	Target	Comment
Extent of reef (Mandatory CSM attribute)	Extent of Sabellaria spinulosa reef, measured by side-scan sonar and ground truths by non-invasive drop down video and grab sampling if necessary once during the reporting cycle. Appropriate guidance should be followed such as that published by Limpenney et al 2010 and Gubbay 2007.	No reduction in extent of reef, subject to natural change. Baseline partially established in Gardline Environmental Ltd. (2010) and MALSF (2010). Further surveys undertaken in 2011 to complete the baseline – analysis ongoing.	Sabellaria spinulosa reef is defined in Gubbay 2007. Broadly speaking three core attributes need to be measured in order to establish whether reef is present and thus assess extent. These are extent itself, patchiness and elevation. At least these three attributes need to be measured using appropriate techniques and resolution in order to assess reef extent. Consideration of changes in extent will need to take account of the dynamic nature of the habitat itself and the sandbank habitats that support the reef. The map on page 7 of the site selection document shows the extent of the features.
Species composition of representative or notable biotopes/Age structure (Discretionary CSM attribute)	Species composition of representative or notable biotopes measured by non-invasive drop down video in previously sampled locations. Age structure may require limited grab sampling.	Reef shows no significant decline in community with different growth phases present, subject to natural change. Baseline yet to be established	Whilst some change in community composition over time is expected (for example, as part of seasonal changes or successional trends) changes in the overall nature of the community across the reef, may indicate deterioration in its condition. Measurement of the Species composition of representative or notable biotopes of this feature is challenging. Remote sensing methods (such as side scan sonar) and drop down video although improving can be unreliable. Therefore limited grab sampling may be required to sample the benthic reef community.
Presence and/or abundance of individual species (Discretionary CSM attribute)	Occurrence and frequency of species. Species to be determined.	No decline in abundance of specified species from an established baseline, subject to natural change Suitable species list yet to be established	Whilst some change in community structure over time is expected (for example, as part of seasonal changes or successional trends) changes in the overall nature of communities (including mobile species) associated with the reefs, e.g. fish, crustacean species, etc may indicate deterioration in the condition of the biodiversity of the reefs. Changes in presence and/or abundance of a species can critically affect the physical and functional nature of the habitat, leading to unfavourable condition. The species selected should serve an important role in the structure and function of the biological community.


Attribute	Measure	Target	Comment
			Where the field assessment judges changes in the presence and/or abundance of specified species to be unfavourable, and subsequent investigation reveals the cause is clearly attributable to natural succession and known cyclical change (such as mass recruitment and dieback of characterising species), the final assessment will require expert judgement by Natural England/JNCC advisers to determine the reported condition of the feature. The feature's condition could be declared favourable where the expert judgement of Natural England/JNCC advisers is certain that the conservation interest of the feature is not compromised by the failure of this attribute to meet its target condition. Where there is a change outside the expected variation or a loss of the conservation interest of the site, (e.g. due to anthropogenic activities or unrecoverable natural losses) then condition should be considered unfavourable.
Species population methods (Discretionary CSM attribute)	Limited grab sampling will be required.	Maintain age/size class structure of individual species, subject to natural change.	In a stable or increasing population all age phases are likely to be present. The presence of areas of variable stages of growth is important in ensuring larval supply and also enhances the species diversity of the reef.

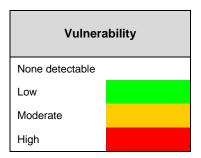
Appendix B Map showing interest features of the Inner Dowsing, Race Bank and North Ridge cSAC



Methods for deriving vulnerability

Sensitivity ³⁴					
None	-				
Low	•				
Moderate	••				
High	•••				





The relative vulnerability of an interest feature or sub-feature is determined by multiplying the scores for relative sensitivity and exposure, and classifying that total into categories of relative vulnerability. For the sandbank sub-features the sensitivity is as defined by MarLIN (2011) and for the *Sabellaria spinulosa* reef the sensitivity is as defined by *Sabellaria spinulosa* reef Habitat Marine Conservation Zone FOCI sensitivity determination (Tillin et al., 2010). The sensitivity assessment for each activity in Appendix D for the subfeature uses the highest (i.e. most precautionary) sensitivity for the range of biotopes used to define this subfeature, where more than one biotope or species is related to a sub-feature (see Appendix F for list of biotopes sub-features consist of).

Relative sensitivity of the interest feature

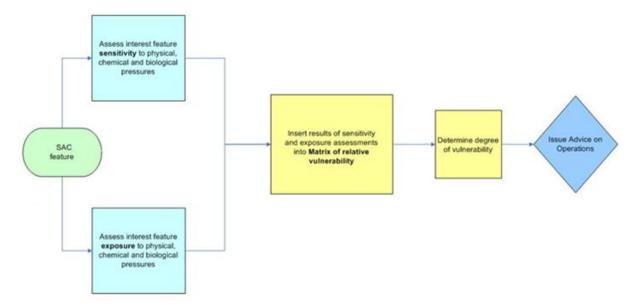
Relative exposure of the interest feature

High (3) Moderate (2) Low (1) None detectable (0) 9 3 High (3) 6 0 Medium (2) 6 4 2 0 3 Low (1) 0 Unknown 0 None (0) 0 0 0 0

Categories of relative vulnerability						
High	6-9					
Moderate	3-5					
Low	1-2					
Vulnerability identified, but not quantified as level of exposure unknown						
None detectable	0					
Insufficient information to make any assessment						

³⁴ Where sensitivities in MarLIN are defined as 'Very Low' they are classified here as 'Low'. Where sensitivities in MarLIN are defined as 'Very High' they are classified here as 'High'.

An assessment of interest features' vulnerability helps to guide site management decisions by highlighting potentially detrimental activities that may need to be managed (or continue to be managed) by the Relevant Authorities.



Summary of operations which may cause deterioration or disturbance to Inner Dowsing, Race Bank and North Ridge cSAC

Operations which may cause deterioration or disturbance	Inner Dowsing, Race Bank and North Ridge cSAC Sabellaria spinulosa reef	Inner Dowsing, Race Bank and North Ridge cSAC Sandbanks slightly covered by seawater all the time
Physical loss		
Removal	✓	✓
e.g. aggregate/navigational dredging, cable/pipeline installation		
Obstruction	✓	✓
e.g.		
Smothering	✓	✓
e.g. aggregate/navigational dredging and disposal of dredge spoil, bio prospecting, benthic trawling, hydraulic dredging, sewerage disposal		
Physical damage		
Changes in Suspended Sediments	✓	✓
e.g. aggregate/navigational dredging and disposal of dredge spoil, bio prospecting, benthic trawling, hydraulic dredging, sewerage disposal		
Surface abrasion (<25mm)	✓	✓
e.g. bio prospecting, benthic trawling, potting/creeling, shellfish harvesting, boating, anchoring		
Shallow abrasion (>25mm)	✓	✓
e.g. aggregate dredging)		
Non-physical disturbance		
Noise	X ²	X ²
e.g. boat activity, seismic		
Visual presence	X ²	X ²
e.g. recreational activity		
Toxic contamination		
Introduction of synthetic compounds	✓	✓
e.g. pesticides, TBT, PCBs, antifoulants, pharmaceuticals		
Introduction of non-synthetic compounds	✓	✓
e.g. heavy metals, hydrocarbons		
Introduction of radionuclides	(✓)	X ²
Non-toxic contamination		
Changes in nutrient loading	X ¹	X ²
e.g. agricultural run-off, outfalls, aquiculture/mariculture, industrial/sewerage discharges		
Changes in organic loading	X ¹	X ²
e.g. agricultural run-off, outfalls, aquiculture/mariculture, industrial/sewerage discharges		

Operations which may cause deterioration or disturbance	Inner Dowsing, Race Bank and North Ridge cSAC <i>Sabellaria</i> spinulosa reef	Inner Dowsing, Race Bank and North Ridge cSAC Sandbanks slightly covered by seawater all the time
Changes in thermal regime	X 1	X ²
e.g. power stations		
Changes in turbidity	✓	✓
 e.g. run-off, aggregate/navigational dredging, benthic trawling, hydraulic dredging, cable/pipeline installation, coastal infrastructure (ports, marinas, coastal defences), oil & gas platforms, wind/wave turbines 		
Changes in salinity	X 1	X ²
e.g. water abstraction, outfalls		
Biological disturbance		
Introduction of microbial pathogens	(✓)	X ²
e.g. outfalls		
Introduction of non-native species and translocation	X ²	X ²
e.g. ballast water, hull fouling		
Selective extraction of species	✓	✓
e.g. bait digging, wildfowling, commercial & recreational fishing), scientific research, bio-prospecting)		

 $^{(\}checkmark)$ represents where there is currently insufficient information to determine either the sensitivity of the habitat and, or the exposure of the habitat to the stated operation

It should be noted that the above examples of operations are indicative and not comprehensive and does not preclude the need for all future activities to be considered by Relevant Authorities with regard to the feature conservation objective and its sensitivity to various pressures.

X ¹Represents where the feature of the SAC is sensitive to but not exposed to the activity.

 $[\]boldsymbol{X}^2$ Represents where the feature of the SAC is not sensitive to and is not exposed to the activity.

Appendix E

Assessment of relative vulnerability of interest features and sub-features of Inner Dowsing, Race Bank and North Ridge cSAC to different categories of operations.

Operations which may cause deterioration or disturbance	Annex ⁻	Annex 1 Sandbanks which are slightly covered with seawater all the time						Annex 1 Biogenic reef		
Subfeature	Dynar	nic sand com	munities	Gravelly r	nuddy sand c	ommunities	Sabe	llaria spinulo	osa reef	
	Sensitivity	Exposure	Vulnerability	Sensitivity	Exposure	Vulnerability	Sensitivity	Exposure	Vulnerability	
Physical loss										
Removal ³⁵ (e.g. harvesting, coastal development)	••	++	Moderate	••	++	Moderate	•••	++	High	
Obstruction (e.g Permanent constructions [oil & gas infrastructure, windfarms, cables] & wrecks)	•••	+	Moderate	•••	+	Moderate	•••	++	High	
Smothering ³⁶ (e.g. by artificial structures, disposal of dredge spoil)	•	+	Low	• 37	+	Low	-	+	None	
Physical damage										
Changes in suspended sediment (e.g. screening plumes from aggregate dredging)	•	+	Low	•	+	Low	-	+	None	
Abrasion (<25mm) (impact on the seabed by	•	+	Low/Moderate	•	+	Low	•••	+	Moderate	

This is equivalent to 'Substratum loss' in MarLIN sensitivity analysis and 'Physical removal' in MCZ sensitivity analysis.

This is equivalent to 'Smothering' in MarLIN sensitivity analysis and 'Siltation rate (High)' in MCZ sensitivity analysis.

³⁷ The only available MarLIN sensitivity assessment for a biotope of Gravelly muddy sand communities (SS.SCS.ICS.SLan) is 'not sensitive' to smothering (MarLIN); typical communities of this sub-feature include epifaunal hydroids, bryozoans, and barnacles etc, their biotic traits dictate at least a low sensitivity to smothering.

commercial fishing, boating, anchoring)									
Shallow Abrasion (>25mm) (e.g. impact on the seabed by commercial fishing, boating, anchorin)	•	++	Low	•	++	Low	•••	+	Moderate

Operations which may cause deterioration or disturbance	Annex 1 Sandbanks which are slightly covered with seawater all the time						Annex 1 Biogenic reef		
Subfeature	Dynami	c sand comr	nunities	Gravelly r	nuddy sand c	ommunities	Sabe	llaria spinulo	osa reef
	Sensitivity	Exposure	Vulnerability	Sensitivity	Exposure	Vulnerability	Sensitivity	Exposure	Vulnerability
Non-physical disturbance									
Noise (e.g. boat activity, seismic, piling)	-	Unknown Level	None detectable	-	Unknown Level	None detectable	-	Unknown Level	Insufficient information
Visual presence (e.g. recreational activity)	-	-	None detectable	-	-	None detectable	-	-	None detectable
Toxic contamination									
Introduction of synthetic compounds (e.g. pesticides, TBT, PCBs)	••	+	Low	••	+	Low	-	+	-
Introduction of non-synthetic compounds (e.g. heavy metals, hydrocarbons)	••	+	Low	•	+	Low	-	+	-
Toxic contamination									
Introduction of radionuclides	Insufficient information	Unknown level	Insufficient information	Insufficient information	Unknown level	Insufficient information	-	Unknown level	-
Non-toxic contamination									
Changes in nutrient loading (e.g. agricultural run-off, outfalls)	••	-	Insufficient information	••	-		-	-	-

Operations which may cause deterioration or disturbance	Annex 1 Sandbanks which are slightly covered with seawater all the time					Annex 1 Biogenic reef			
Subfeature	Dynami	c sand comn	nunities	Gravelly r	nuddy sand c	ommunities	Sabe	llaria spinulo	osa reef
	Sensitivity	Exposure	Vulnerability	Sensitivity	Exposure	Vulnerability	Sensitivity	Exposure	Vulnerability
Non-toxic contamination									
Changes in organic loading (e.g. mariculture, outfalls)	••	-	Insufficient information	••	-	-	-	-	-
Changes in thermal regime (e.g. power stations)	••	-	Insufficient information	••	-	-	-	-	-
Changes in turbidity ³⁸ (e.g. run-off, dredging)	•	+	Low	•	+	Low	-	+	1
Changes in salinity (e.g. water abstraction, outfalls)	••	-	Insufficient information	••	-	-	•	-	-
Biological disturbance									
Introduction of microbial pathogens	Insufficient information	Insufficient information	Insufficient information	Insufficien t informatio n	Insufficient information	Insufficient information	-	Unknown level	-
Introduction of non-native species and translocation	Insufficient information	Insufficient information	Insufficient information	Insufficien t informatio n	Insufficient information	Insufficient information	-	Unknown level	-
Selective extraction of species ³⁹ (e.g. bait digging, wildfowling, commercial & recreational fishing)	••	-	Vulnerability identified, but not quantified		-	Vulnerability identified, but not quantified	••	-	Vulnerability identified, but not quantified

This is equivalent to 'Increase in turbidity' and 'Decrease in turbidity' in MarLIN sensitivity analysis and 'Siltation changes (Low)' in MCZ sensitivity analysis.

39 This is equivalent to 'Displacement' in MarLIN sensitivity analysis and 'Penetration and/or disturbance of the substrate below the surface of the seabed' in MCZ sensitivity analysis.

Appendix F

Risk of damage to Inner Dowsing, Race Bank and North Ridge Sabellaria Reefs from current or planned activities (based on vulnerability identified in Appendix E).

Risk key: Low=low risk of damage to feature; Moderate=moderate risk of damage to feature; High=high risk of damage to feature.

(High risk activities will be those to which the feature is highly or moderately vulnerable, and for which there is insufficient management)

List of pressures which may cause deterioration or disturbance (with example activities)		Inner Dowsing, Race Bank and North Ridge Reef: Sabellaria Reefs						
		Vulnerability Activity associated with pressure Current management Level of Risk A		Action advised				
Physical Damage	Surface Abrasion (<25mm) and Shallow Abrasion (>25mm)	Moderate vulnerability	Demersal fishing	No site-specific management of this activity currently in place.	High	Competent Authority to assess and consider need for management measure(s) under Common Fisheries Policy		

Biotopes used to determine site sensitivity

Inner Dowsing, Race Bank and North Ridge cSAC Biotopes used to determine site sensitivity ⁴⁰			
Dynamic sand communities ⁴¹		Reference for biotope source in site	
SS.SSa.IFiSa.NcirBat	Nephtys cirrosa and Bathyporeia spp. in infralittoral sand	Centrica (2009); Entec (2008a)	
SS.SSa.IFISa.IMoSa	Infralittoral mobile clean sand with sparse fauna	Centrica (2009) ; Entec (2008a)	
SS.SCS.ICS.Glap	Glycera lapidum in impoverished infralittoral mobile gravel and sand	Centrica (2009)	
SS.SCS.CCS.PomB	Pomatoceros triqueter, Balanus crenatus and bryozoan crusts on mobile circalittoral cobbles and pebbles	Entec (2008a)	
SS.SCS.CCS.MedLumVen	Venerid bivalves in circalittoral coarse sand or gravel	Entec (2008a)	
SS.SSa.IMuSa.EcorEns	Echinocardium cordatum and Ensis spp. in lower shore or shallow sublittoral muddy fine sand.	Entec (2008a)	
SS.SSa.IFISa.ScupHyd	Sertularia cupressina and Hydrallmania falcata on tide- swept sublittoral sand with cobbles or pebbles.	Entec (2008a)	

⁴⁰ Biotopes used are according to JNCC 04.05 codes and JNCC 04.05 names. In cases where more than one biotope sensitivity assessment could be used for a sub-feature, the highest known sensitivity was used. These listed biotopes may be reviewed to reflect new evidence/survey results.

listed biotopes may be reviewed to reflect new evidence/survey results.

41 SS.SSa.IFISa.ScupHyd, SS.SCS.ICS.Glap, and SS.SSa.IFISa.ImoSa are listed as biotopes of dynamic sand communities but were not use for sensitivity since no sensitivities were available for these biotopes on the MarLIN website.

SS.SCS.ICS.SLan	Dense Lanice conchilega and other polychaetes in tide-swept infralittoral sand and mixed gravelly sand.	Centrica (2009); Entec (2008a)
Gravelly muddy sand communities ⁴²		
SS.SCS.ICS.SLan	Dense Lanice conchilega and other polychaetes in tide-swept infralittoral sand and mixed gravelly sand.	Centrica (2009); Entec (2008a)
SS.SCS.ICS.HeloMsim	Hesionura elongata and Microphthalmus similis with other interstitial polychaetes in infralittoral mobile coarse sand	Centrica (2009)
Sabellaria spinulosa reefs		
Not applicable	Not applicable	Limpenny et al. (2011)

⁴² SS.SCS.ICS.HeloMsim is listed as a biotope of gravelly muddy sand communities but was not used for sensitivity since no sensitivities were available for this biotope on the MarLIN website.

Page **50** of **50**