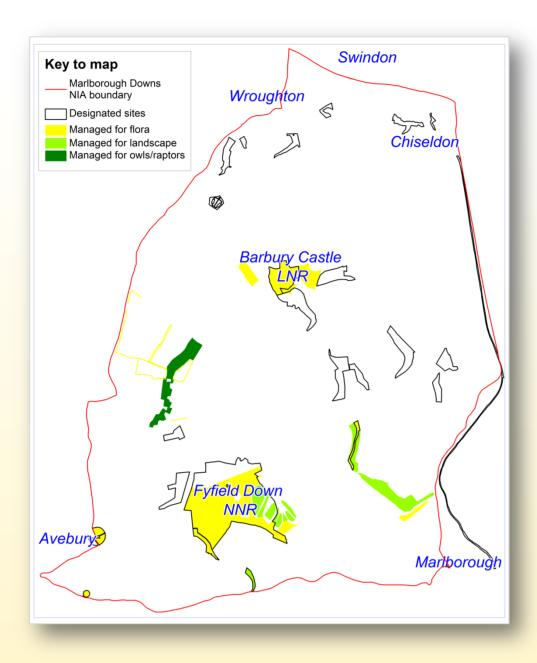
The Marlborough Downs Landscape, Wildlife and People

Aspirations

2012

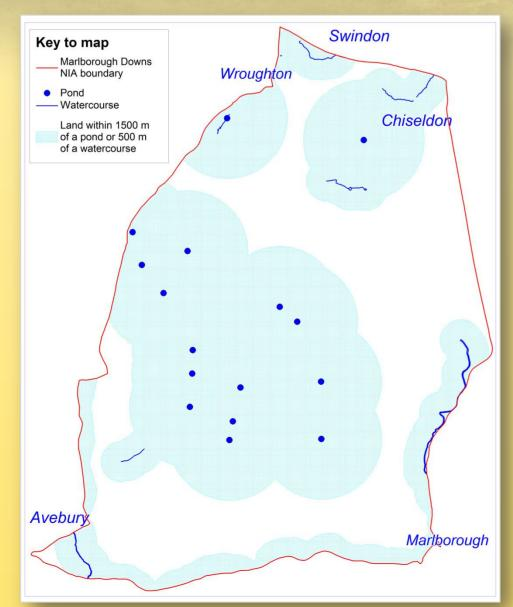


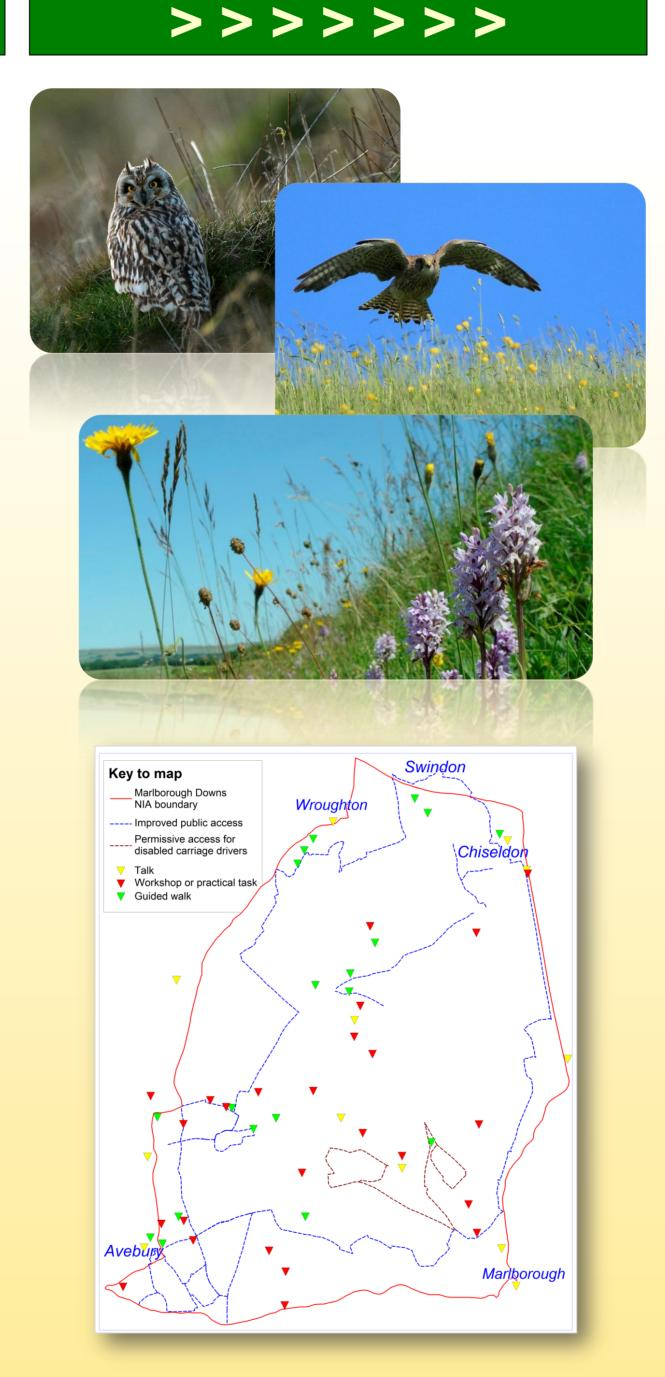
Wildlife corridors linking wellmanaged habitat

Connecting people with the landscape ... and people with people



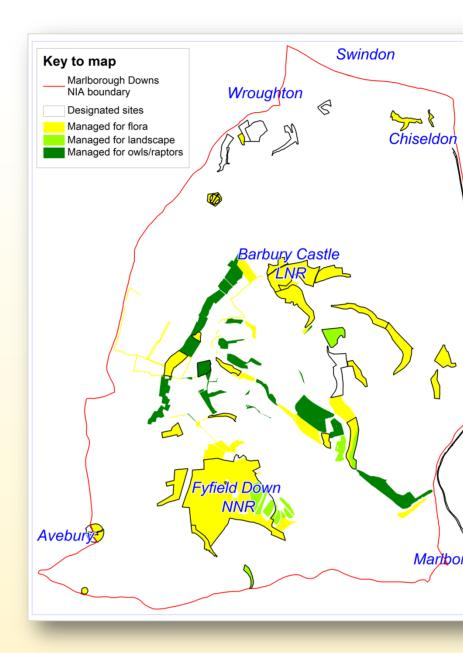
Oases for wildlife – a necklace of dewponds across the Downs



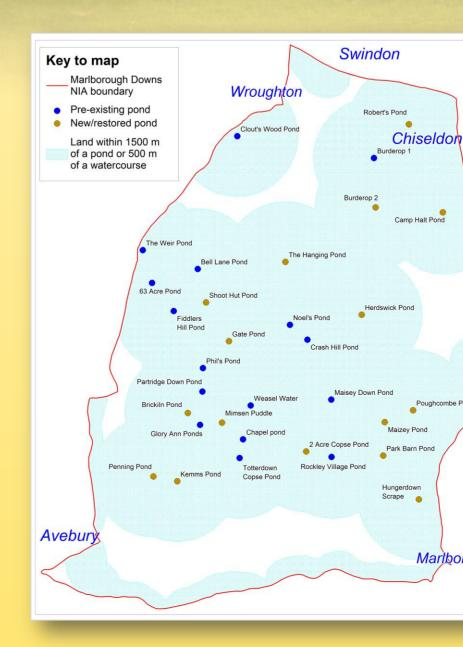




2015









Achievements

Continuous grassland/scrub corridor from east to west.

 \checkmark

 \checkmark

 \checkmark

- Route from Fyfield Down NNR to Barbury Castle LNR without setting foot on intensively managed land
- Seven new Wildlife Sites
- More owls and raptors
- 47 miles of improved access on Public Rights of Way
- 8½ miles of permissive access for disabled carriage drivers
 - 115 events attended by over 4,300 people
- 11 ponds created and 5 restored (one dating from Mediaeval times)
- Area of land with a reliable water source increased by 38% to 86% of NIA
 - And so much more!

Find out what else we've been up to....

www.mdnia.org.uk info@mdnia.org.uk 01380 871012









This project has been supported by Defra, DCLG, Environment Agency, Forestry Commission and Natural England Poster design by Jemma Batten, Project Manager