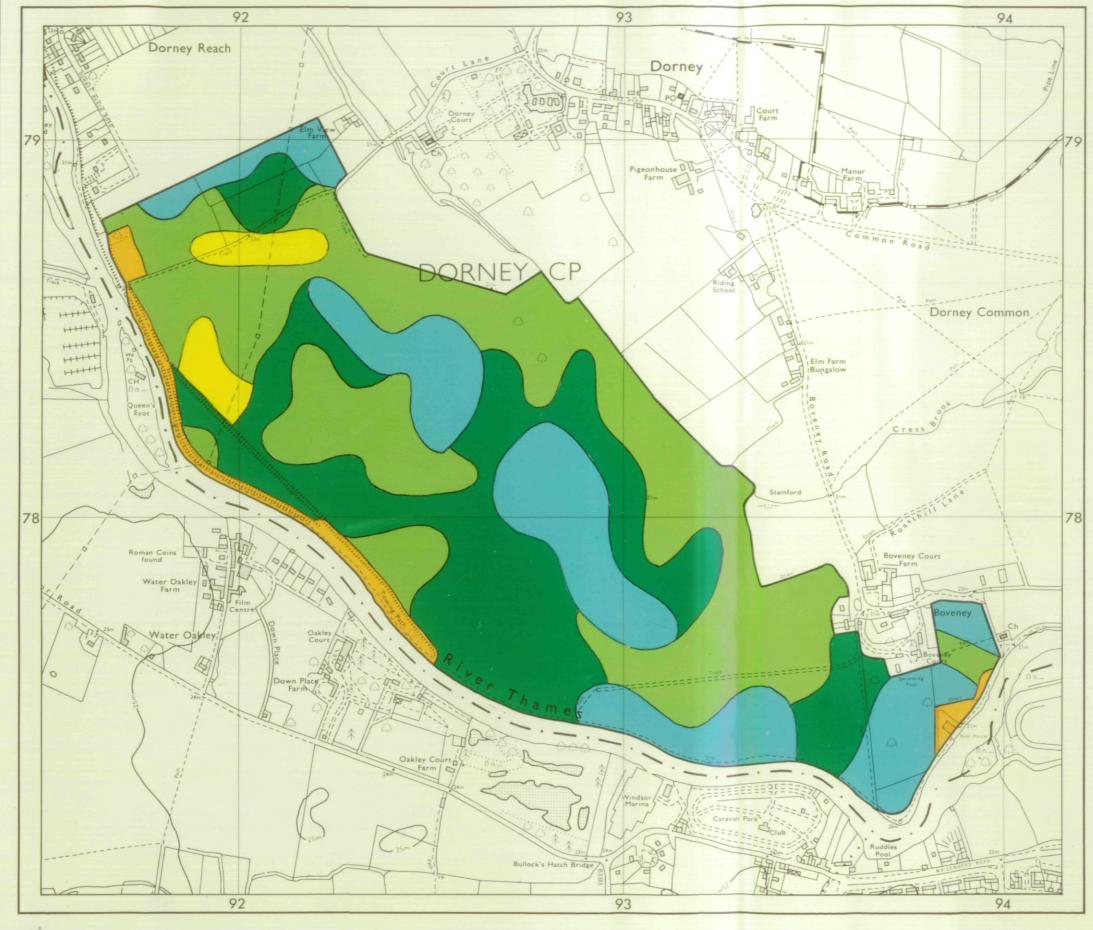
Boveney Court Farm, Dorney, Buckinghamshire



Agricultural Land Classification

AGRICULTURAL LAND

Grade		Quality	Area	% of Total
Grade 1	Not present	excellent	h	a %
Grade 2		very good	41.5 h	24 %
Grade 3a		good	53.2 ha	31%
Grade 3b		moderate	71.1 ha	42%
Grade 4		poor	5.8 ha	3%
Grade 5	Not present	very poor	ha	3 %

Total area of agricultural land surveyed 171.6 ha

Agricultural buildings

Woodland

Not preser

Not surveyed

Not preser

NON-AGRICULTURAL LAND

Land predominantly in urban use

Land in non-agricultural use

Total area of site

178.3 ha

For further information consult "Agricultural Land Classification of England and Wales (Revised guidelines and criteria for grading the quality of agricultural land)", M.A.F.F., 1988.

SOURCE MAPS

SU 97 NW



Surveyed by the Resource Planking Group 12/90
Map compiled and produced by the Cartographic Unit,
Farm and Countryside Service, South East Region, Reading.
Reference no. 0302/006/90

Ordnance Survey information reproduced with the sanction of the Controller, H.M.S.O.

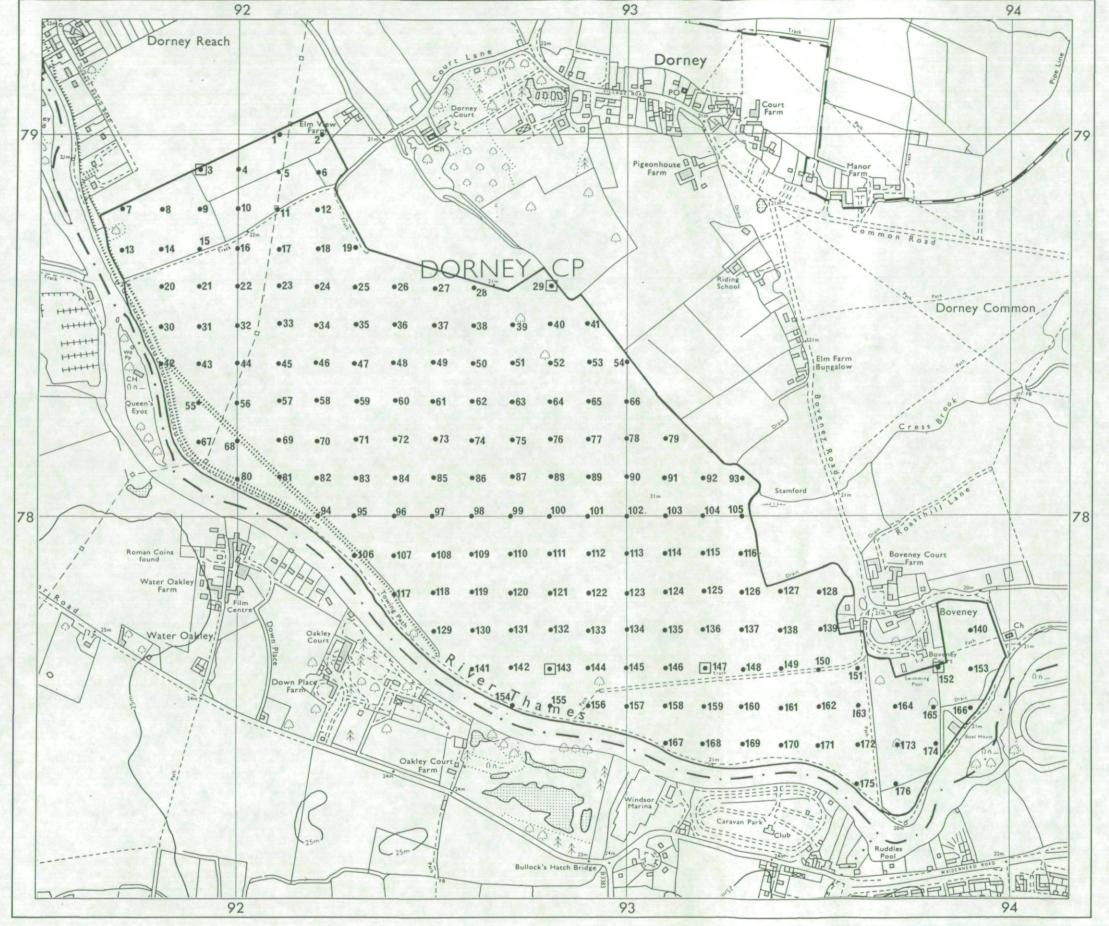
Reproduction of this map in whole or in part is prohibited without the prior permission of M.A.F.F.

This map is accurate only at the scale shown.

© Crown Copyright reserved 1991



Boveney Court Farm, Dorney, Buckinghamshire



Location of Auger Borings

5 Auger boring

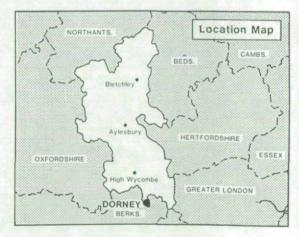
Profile pit

Surveyed by the Resource Planning Group 12/90
Map compiled and produced by the Cartographic Unit,
Farm and Countryside Service, South East Region, Reading.

Reference no. 0302/006/90

SOURCE MAPS

SU 97 NW



Ordnance Survey information reproduced with the sanction of the Controller, H.M.S.O.

Reproduction of this map in whole or in part is prohibited without the prior permission of M.A.F.F.

This map is accurate only at the scale shown.



SCALE 1:10.000

100 0 100 200 300 400 500 600 700 800 900 1000

Metres