

Legend

6c: Limestone Dales

7a: Chalk Wolds

6d: Limestone Farmlands

10a: Forest Hills and Ridges

6a: Limestone Scarps and Dipslopes

7b: Wolds Scarps, Ridges and Valleys

6b: Upland Limestone Pastures



Built Up Area

Group 1: Coast and Sea



1a: Coastal Saltmarshes and Mudflats

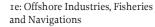
1b: Coastal Dunes, Beach and



Intertidal Sand Flats ıc: Shallow Coastal Waters



rd: Shallow Inlet Bay



Group 2: Fenland and Fenland Margins



2a: Settled Fens and Marshes



2b: Planned and Drained Fens and Carrlands



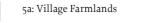
2c: Fen and Marsh Margin Farmlands

3b: Sandland Farmlands

Group 4: Lowland Vales

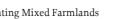
- 4a: Unwooded Vales
- 4b: Wooded Vales

Group 5: Village Farmlands



5b: Wooded Village Farmlands

5c: Undulating Mixed Farmlands



8a: Clay Wolds

Group 9: Coalfields

Group 8: Clay Wolds

Group 7: Chalk Wolds



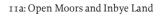
9a: Settled Coalfield Farmlands

10b: Sandstone Forests and Heaths

100: Wooded Slopes and Valleys

10d: Forested Ancient Hills

Group 11: Gritstone Moors and Fringes



11b: Moorland Valleys

11c: Settled Valleys and Enclosed Gritstone Uplands

11d: Upland Pastoral Hills and Valleys

LDĀDESIGN

CHECKED IH DWG.NO 2757/Map 1 APPROVED SC DRAWN CM