



Ministry of Agriculture, Fisheries and Food Agricultural Land Classification

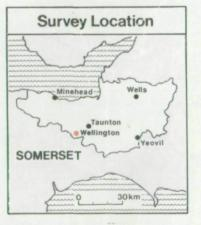


Other Land Categories



* Grade/Category not present within survey area

Further details contained in revised Agricultural Land Classification, M.A.F.F. 1988.



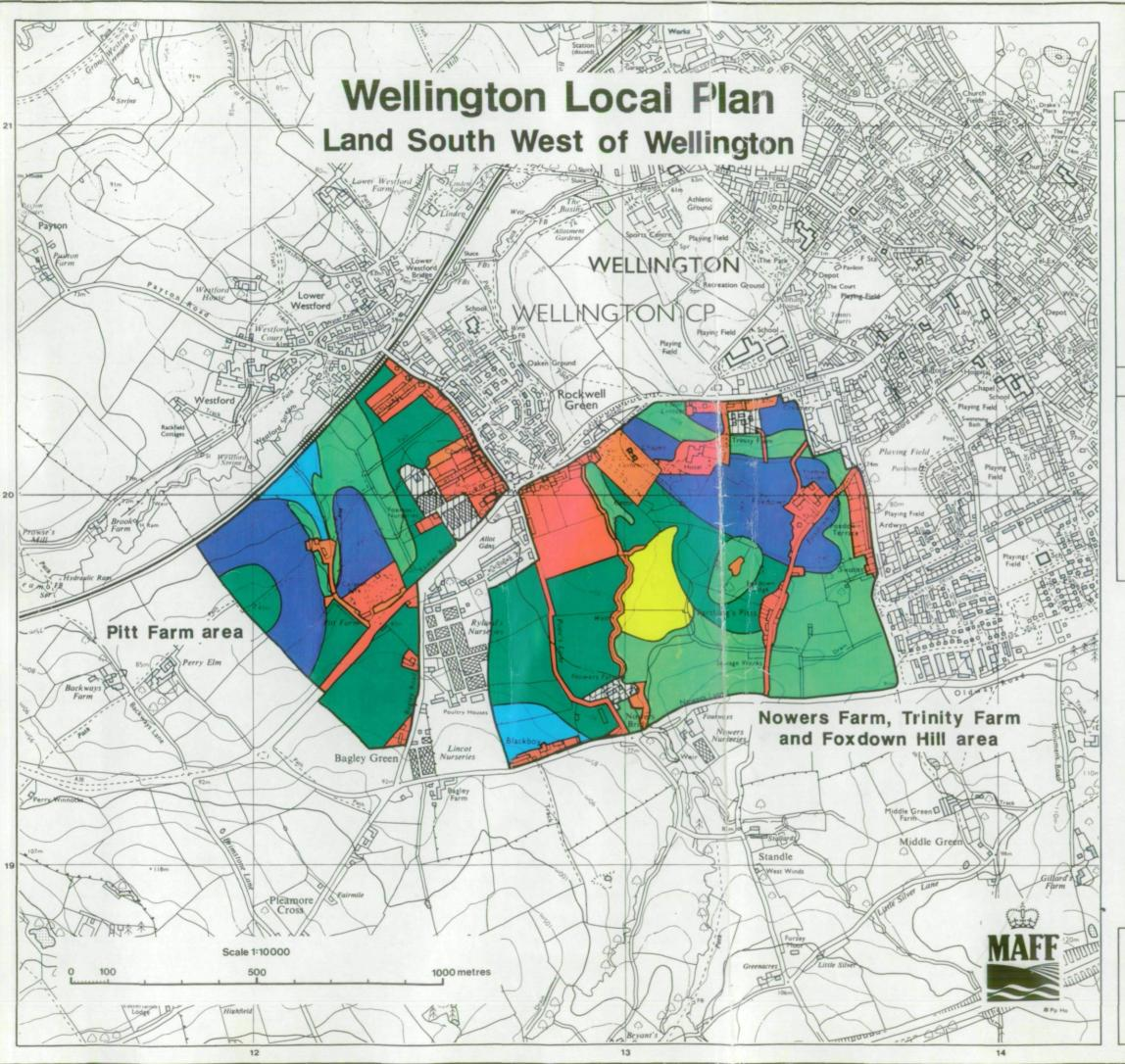
The information is accurate at the base map scale but any enlargement would be misleading.

Reproduction in whole or in part by any means is prohibited without the prior permission of M.A.F.F.


Surveyed by the Resource Planning Group Jan 1990. Map produced by the Cartographic Unit, Farm and Countryside Service. M.A.F.F., Bristol. Ref.no. 177/89

Based upon the 1989 Ordnance Survey 1:10 000 map with the permission of The Controller of Her Majesty's Stationery Office, Crown Copyright Reserved.

© Crown Copyright Reserved 1990



Ministry of Agriculture, Fisheries and Food Agricultural Land Classification



A

Urban Agricultural buildings

Non - agricultural Open water

*W

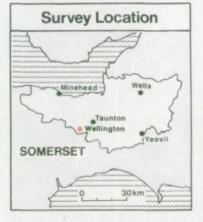
Woodland

W Not surveyed

Further details contained in revised

Agricultural Land Classification, M.A.F.F. 1988.

* Grade/Category not present within survey area



The information is accurate at the base map scale but any enlargement would be misleading.

Reproduction in whole or in part by any means is prohibited without the prior permission of M.A.F.F.

Surveyed by the Resource Planning Group Jan 1990. Map produced by the Cartographic Unit, Farm and Countryside Service, M.A.F.F, Bristol. Ref.no. 177/89

Based upon the 1980 Ordnance Survey 1:10 000 map with the permission of The Controller of Her Majesty's Stationery Office, Crown Copyright Reserved.

© Crown Copyright Reserved 1990

