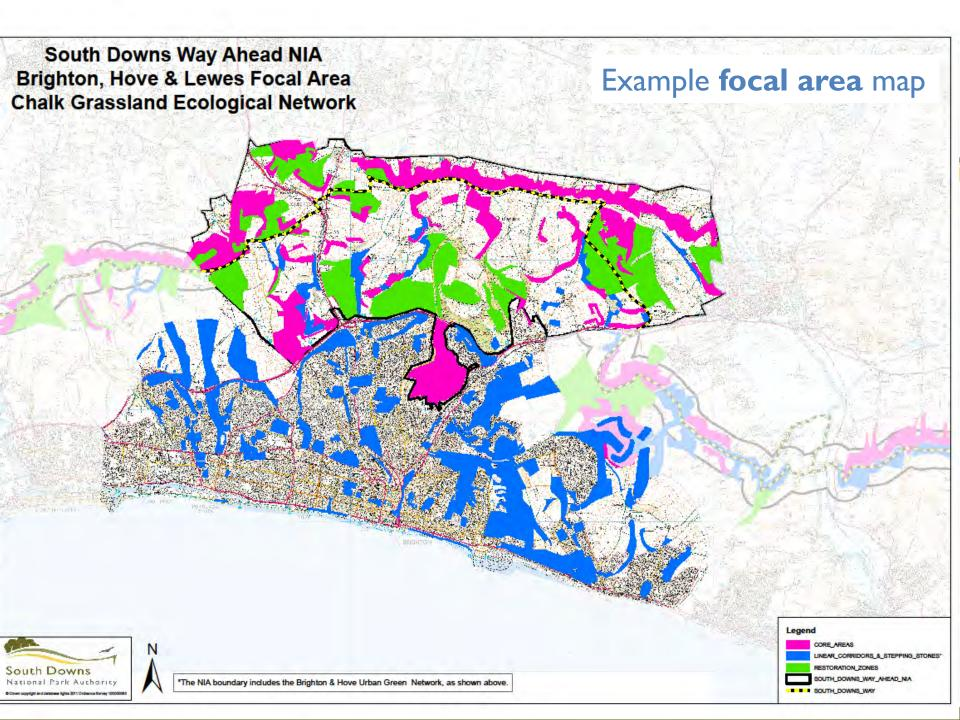
'South Downs Way Ahead'











South Downs Way Ahead Partnership

(I) Arun and Rother Rivers Trust, (2) Brighton & Hove City Council, (3) Brighton University, (4) Butterfly Conservation, (5) Eastbourne Borough Council, (6) Environment Agency, (7) Forestry Research, (8) Game & Wildlife Conservation Trust, (9) Hampshire Biodiversity Information Centre, (10) Hampshire & Isle of Wight Wildlife Trust, (11) Leeds University, (12) Lewes District Council, (13) Lewes & Ouse Valley Eco-nomics Group, (14) National Trust, (15) Natural England, (16) Portsmouth Water, (17) Royal Botanic Gardens Kew, (18) Royal Society for the Protection of Birds, (19) Rural Economy and Land Use Programme (Newcastle University), (20) South Downs Land Management Group, (21) South Downs National Park Authority, (22) South Downs Network, (23) South Downs Society, (24) South East Water, (25) Southern Water, (26) Steyning Downland Scheme, (27) Sussex Biodiversity Record Centre, (28) Sussex Wildlife Trust, (29) Winchester City Council

Key: Community group Local government Research institute National government NGO Local partnership/network

Regional government Business

NIA objectives

- I. Walk the Chalk
- 2. Linking the Fragments
- 3. Surface to Groundwater

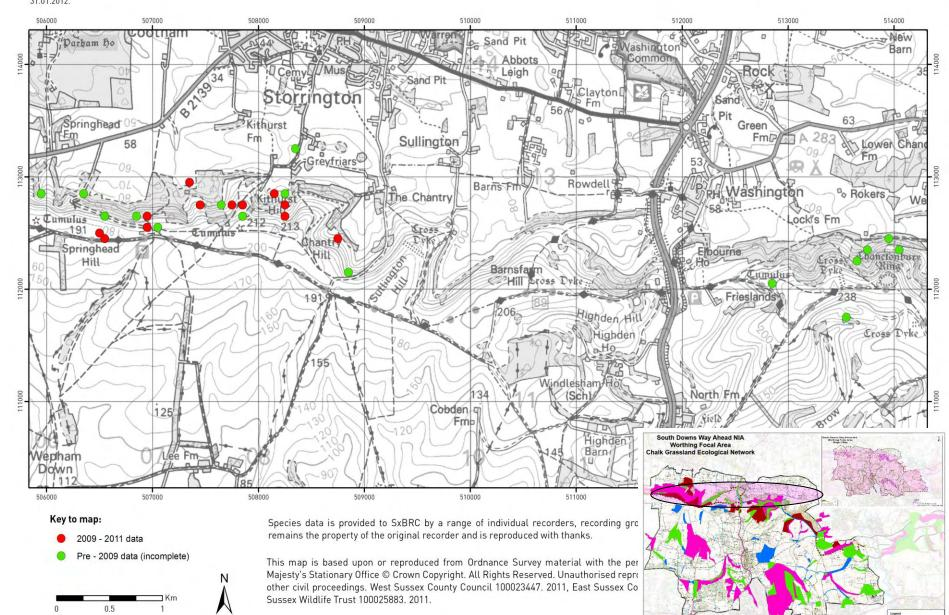
- 4. Town to Down
- 5. Valuing the Chalk



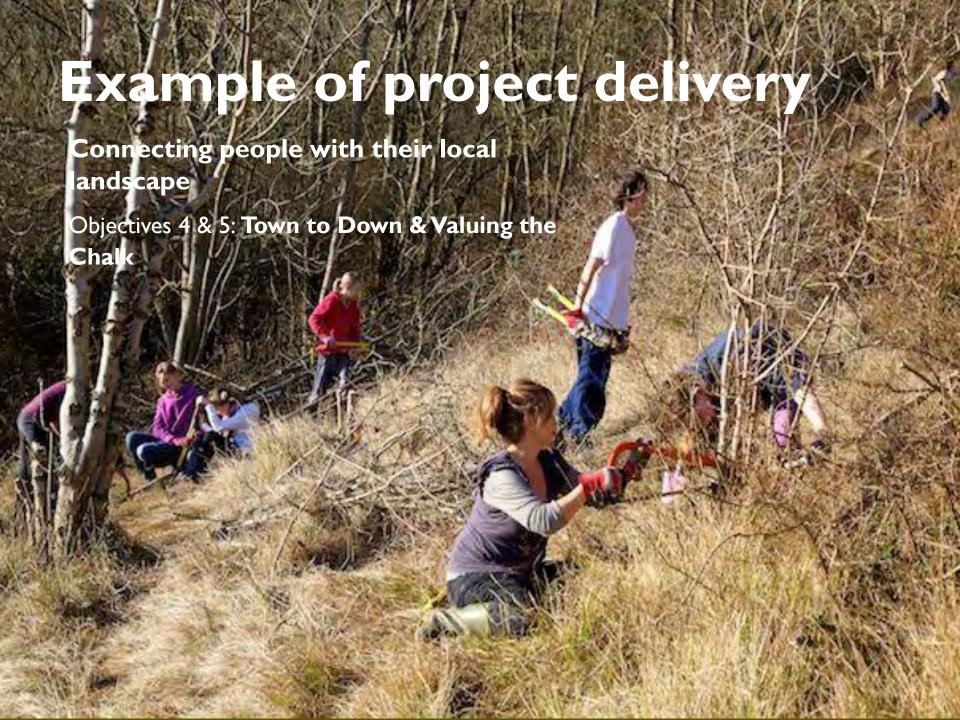
Duke of Burgundy Hamearis lucina records.

Prepared for Nigel James, South Downs National Park Authority. Our Ref: ESD/12/42. 31.01.2012.













Strengths

Good staff resources

Acted as a catalyst & accelerated action


Land manager involvement

Urban / rural interface

Value for money

Unlocked additional resources

Complements other work



Areas for Development

Partnership

Monitoring & Evaluation

Branding / Marketing

Considering the Future

