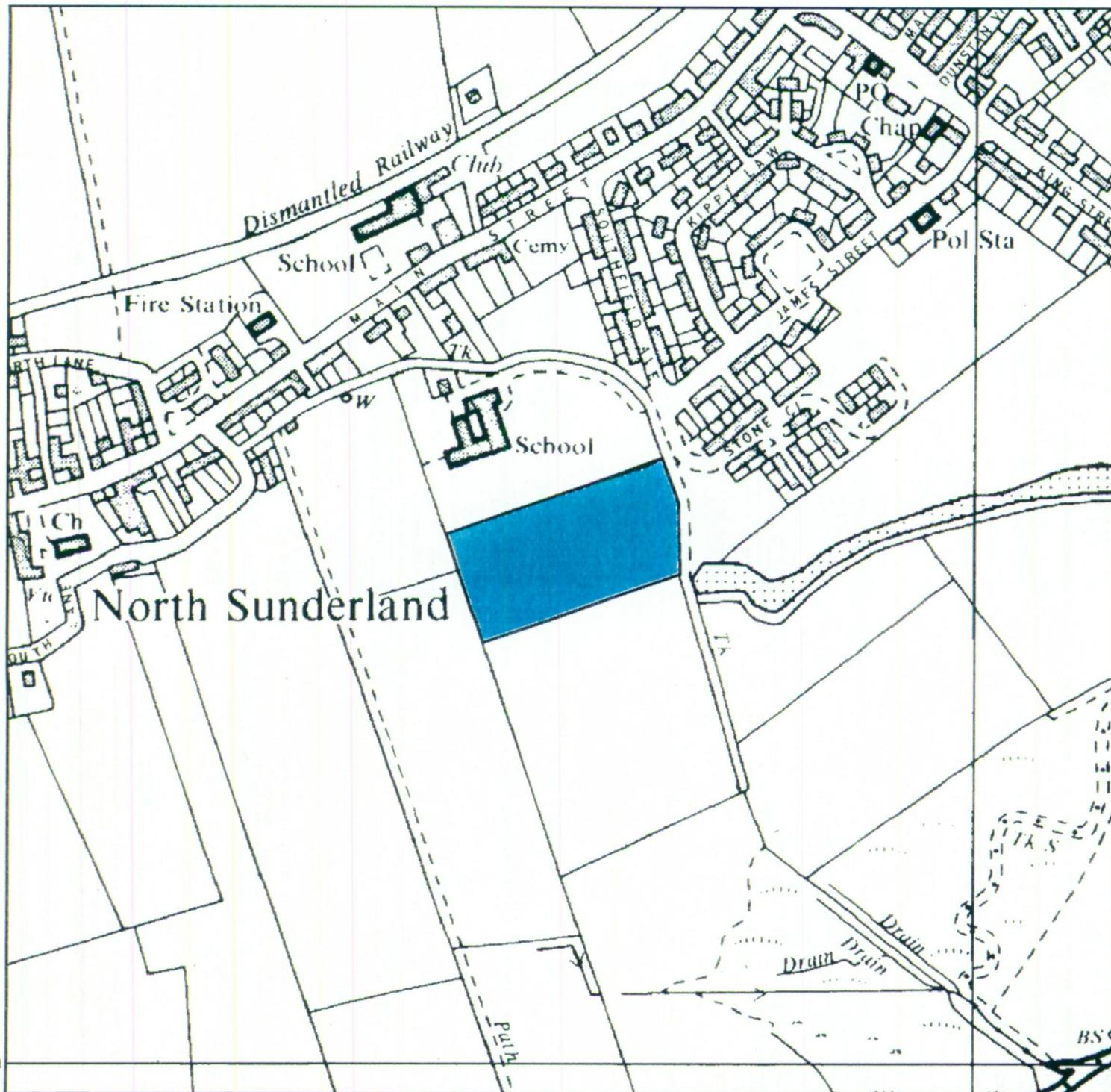


Agricultural Land Classification

BERWICK BOROUGH WIDE LOCAL PLAN

Site 10 Seahouses Policy R4



Agricultural Land

Grade	Quality	Area (ha)
1	Excellent	Nil
2	Very Good	2.0
3a	Good	Nil
3b	Moderate	Nil
4	Poor	Nil
5	Very Poor	Nil


Other Land Categories

Urban	Area (ha)
Non-Agricultural	Nil
Woodland	Nil
Agricultural Buildings	Nil
Open Water	Nil
Not Surveyed	Nil

Total agricultural land area 2.0
Total survey area 2.0

* Grade/category not present within survey area

Scale - 1:5,000



Further details contained in MAFF (1988) Agricultural Land Classification of England and Wales - Revised guidelines and criteria for grading the quality of agricultural land. MAFF (Publications), London SE99 7TP.

The information is accurate at the basic map scale but any enlargement would be misleading.

Reproduction in whole or in part by any means is prohibited without the prior permission of MAFF.

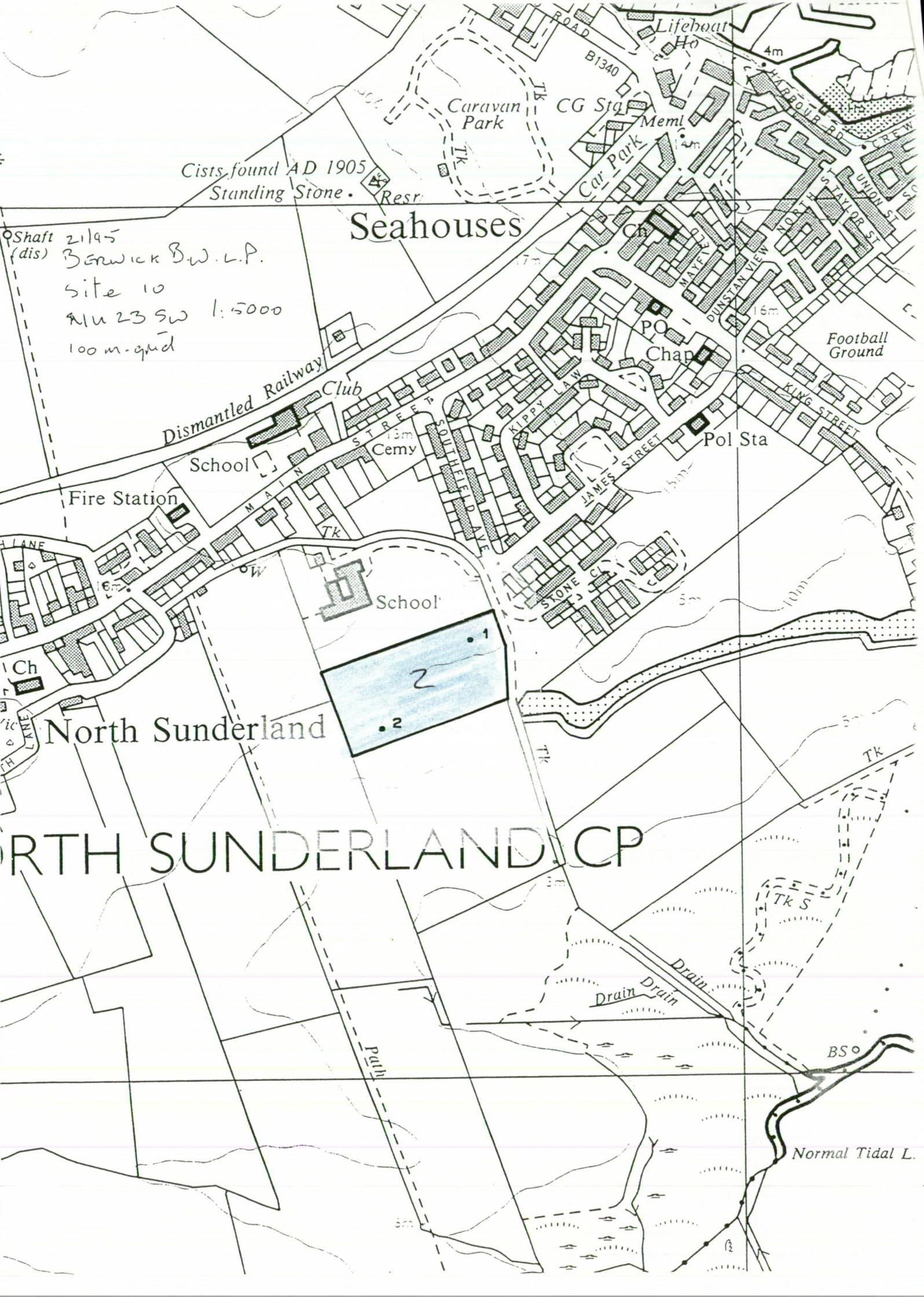
Surveyed and drawn by the Resource Planning Team, ADAS Strarunny Unit Leeds

Based on the 1987 Ordnance Survey 1:50,000 map with the permission of the Controller of Her Majesty's Stationery Office.

Source Map(s): NU 23 SW

Reference no. 21/95

© Crown Copyright Reserved 1995



Cists found AD 1905
Standing Stone. Resr

Seahouses

Shaft 21195
(dis) Berwick B.W.L.P.
site 10
N10 23 SW 1:5000
100 m. quad

Dismantled Railway

Club

School

Fire Station

School

North Sunderland

ORTH SUNDERLAND CP

Normal Tidal L.