Identification of Functionally Linked Land supporting SPA waterbirds in the North West of England – Phase 2 Appendix 7 – Qualifying Species Buffer Plans

BOWLAND ECOLOGY. 2022. December 2022

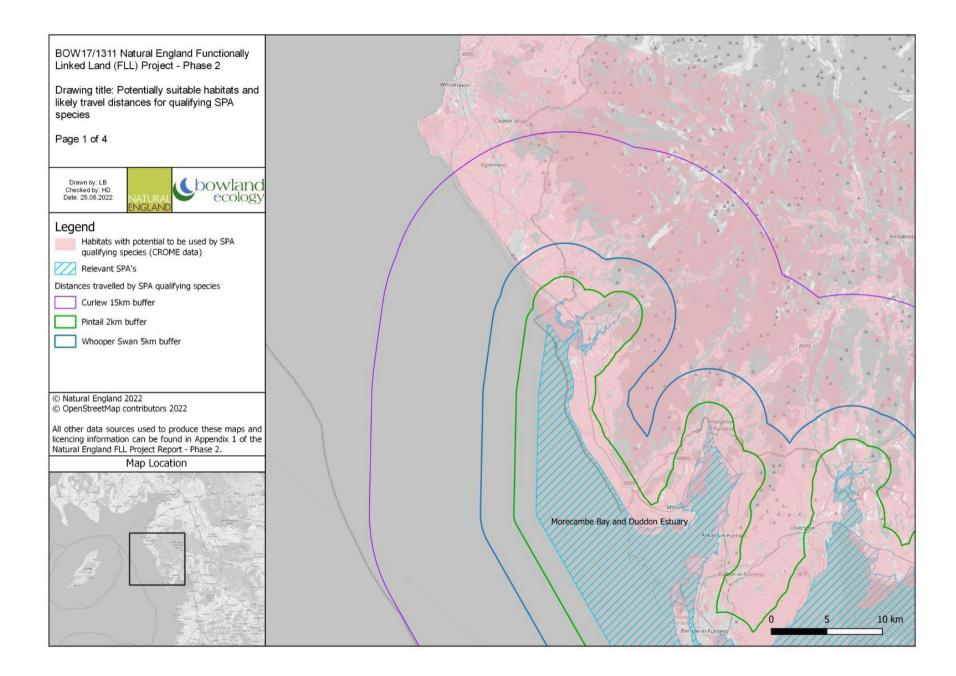
Natural England Commissioned Report NECR483

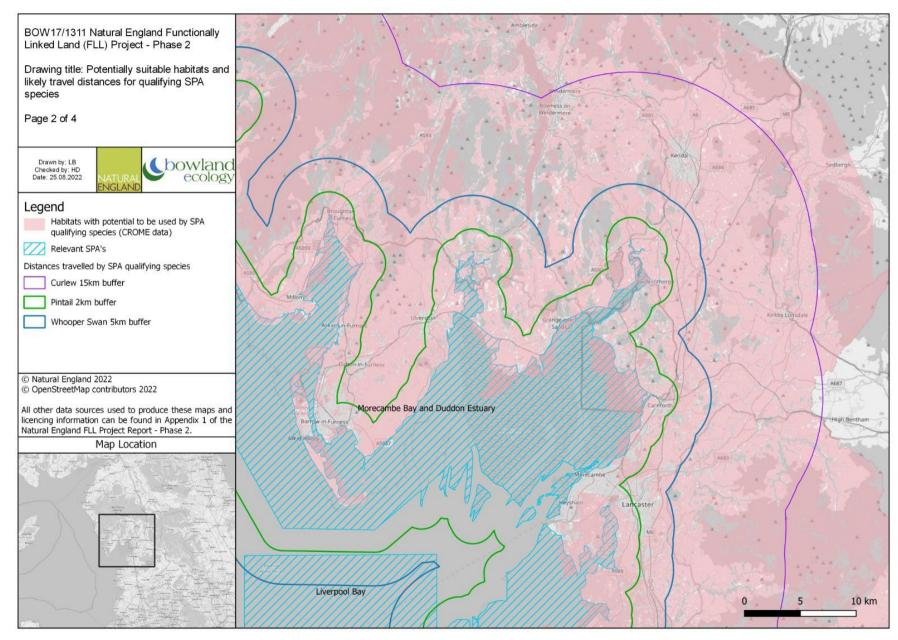


www.gov.uk/natural-england

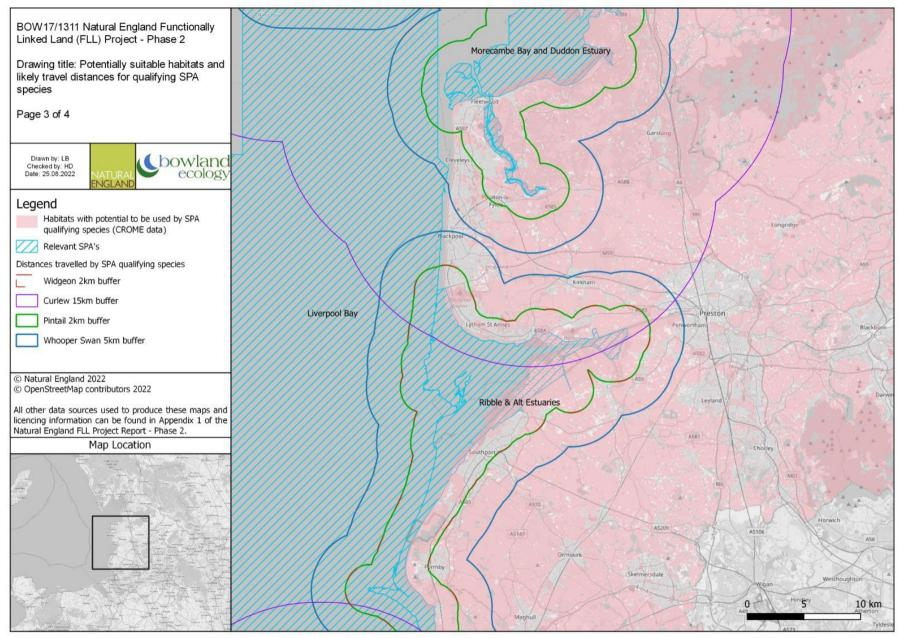
This document includes maps to show the different distances that certain qualifying species could travel from the six SPA's in the study. The SPA's are shown as light blue hashed polygons. The different coloured lines represent the different buffers for each species.

© JNCC 2016

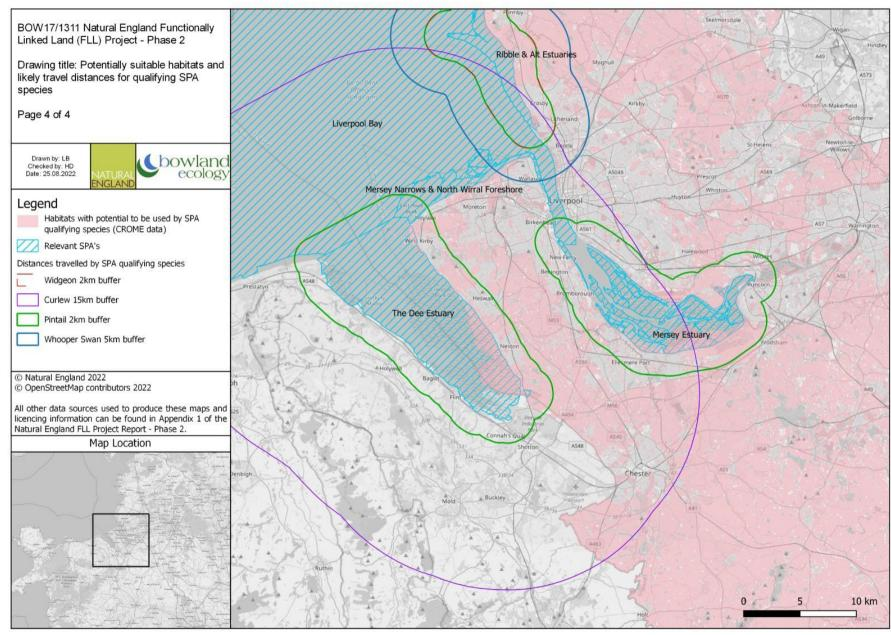




Page 2 of 7



rage **3** 01 1



Page 4 of 7



www.gov.uk/natural-england