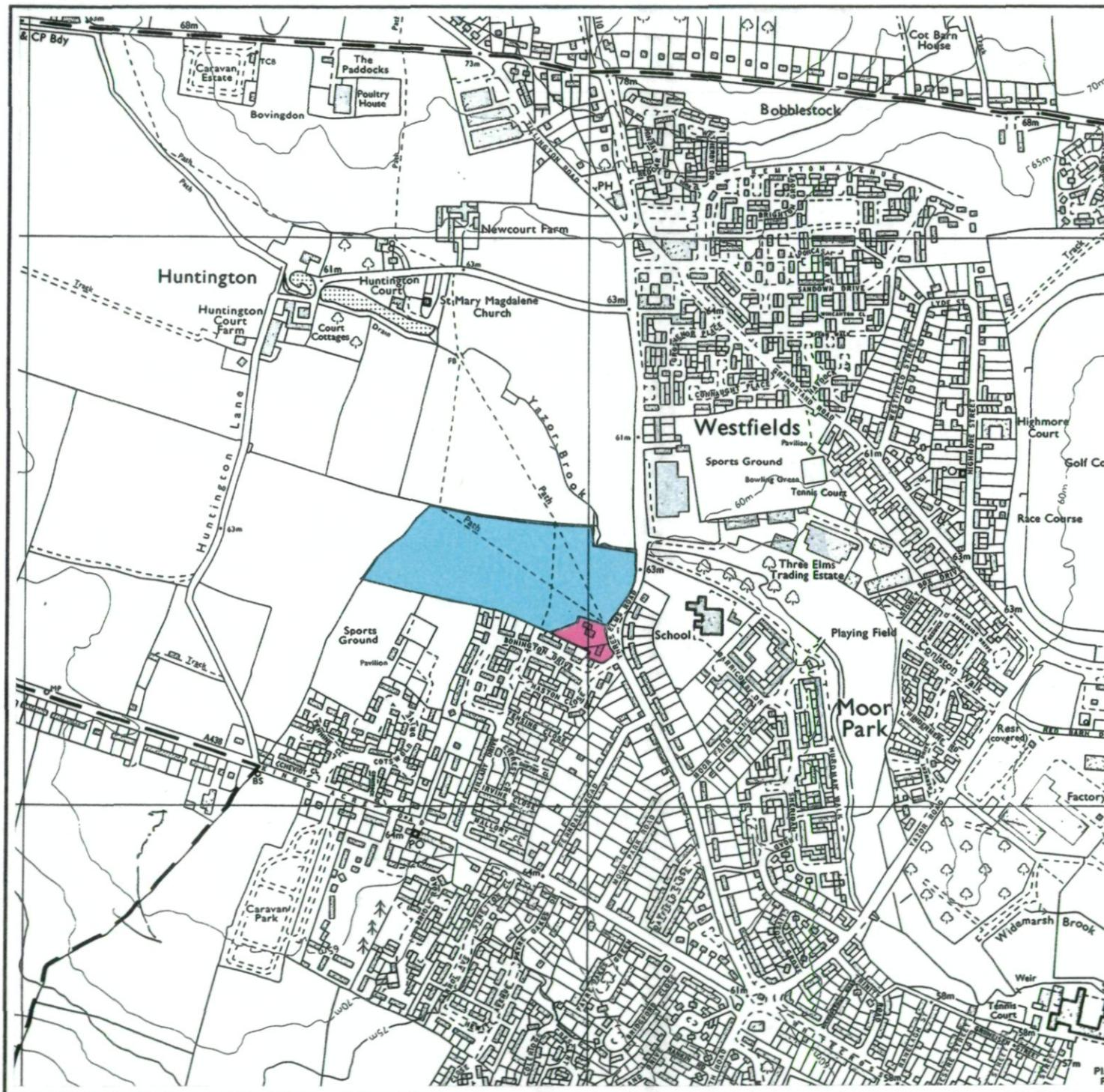


## Agricultural Land Classification

# Three Elms Road Hereford



### Agricultural Land

Grade	Quality	Area (ha)
1	Excellent	nil
2	Very Good	6.7
3a	Good	nil
3b	Moderate	nil
4	Poor	nil
5	Very Poor	nil

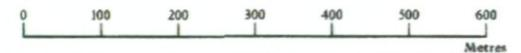
### Other Land Categories

Symbol	Category	Area (ha)
■	Urban	0.4
*	Non-Agricultural	nil
W	Woodland	nil
*	Agricultural Buildings	nil
*	Open Water	nil
*	Not Surveyed	nil

Total agricultural land area 6.7  
Total survey area 7.1

\* Grade/category not present within survey area

Scale - 1:10,000



Further details contained in MAFF (1988) Agricultural Land Classification of England and Wales - Revised guidelines and criteria for grading the quality of agricultural land. MAFF (Publications), London SE99 7TP.

The information is accurate at the basic map scale but any enlargement would be misleading.

Reproduction in whole or in part by any means is prohibited without the prior permission of MAFF.


Surveyed and drawn by the Resource Planning Team, ADAS Sturway Unit Wolverhampton  
Based on the 1984 Ordnance Survey 1:10,000 map with the permission of the  
Controller of Her Majesty's Stationery Office.  
Source Map(s): 90445E  
Reference no. 10294  
© Crown Copyright Reserved 1994

# Agricultural Land Classification

## Three Elms Road Hereford

### AUGER BORINGS

Soil Pits ■



Further details contained in MAFF (1988) Agricultural Land Classification of England and Wales - Revised guidelines and criteria for grading the quality of agricultural land. MAFF (Publications), London SE99 7TP.

The information is accurate at the base map scale but any enlargement would be misleading.

Reproduction in whole or in part by any means is prohibited without the prior permission of MAFF.

Surveyed and drawn by the Resource Planning Team, ADAS Sturatory Unit Wolverhampton  
Based on the 1986 Ordnance Survey 1:10,000 map with the permission of the  
Controller of Her Majesty's Stationery Office.

Source Mapsh: SO445E

Reference no. 10294

© Crown Copyright Reserved 1994

